DOI: 10.5586/asbp.3596

Publication history

Received: 2018-07-26 Accepted: 2018-11-05 Published: 2018-12-31

Handling editor

Bronisław Wojtuń, Faculty of Biological Sciences, University of Wrocław, Poland

Authors' contributions

WM and BK coordinated the study; WM, KO, and WZ conducted the fieldwork; BK and PO conducted taxonomic evaluations; BK, PO, and JS run data analysis; all the authors contributed to the concept of the work and to the manuscript writing

Funding

The Jagiellonian University expeditions in Svalbard were conducted and supported within the following projects: (i) in 2005 "The structure, evolution and dynamics of the lithosphere, cryosphere and biosphere in the European sector of the Arctic and Antarctic" (PBZ-KBN-108/ P04/2004), and (ii) in 2016 "Southeastern Spitsbergen landscape-seascape and biodiversity dynamics under current climate warming", which benefited from the support of the Prince Albert II of Monaco Foundation (http://www.fpa2.com). The study was also supported from statutory funds of Institute of Botany, Polish Academy of Sciences (PAS) and Institute of Nature Conservation PAS.

Competing interests

No competing interests have been declared. The contents of this paper are the sole responsibility of the authors and can under no circumstances be regarded as reflecting the position of the Prince Albert II of Monaco Foundation.

Copyright notice

© The Author(s) 2018. This is an Open Access article distributed under the terms of the Creative Commons Attribution License, which permits redistribution, commercial and noncommercial, provided that the article is properly cited.

Citation

Maciejowski W, Osyczka P, Smykla J, Ziaja W, Ostafin K, Krzewicka B. Diversity and

ORIGINAL RESEARCH PAPER

Diversity and distribution of lichens in recently deglaciated areas of southeastern Spitsbergen

Wojciech Maciejowski¹, Piotr Osyczka², Jerzy Smykla³, Wiesław Ziaja⁴, Krzysztof Ostafin⁴, Beata Krzewicka^{5*}

¹ Institute of the Middle and Far East, Jagiellonian University, Gronostajowa 3, 30-387 Cracow, Poland

² Institute of Botany, Jagiellonian University, Gronostajowa 3, 30-387 Cracow, Poland

³ Institute of Nature Conservation, Polish Academy of Sciences, Mickiewicza 33, 31-120 Cracow, Poland

⁴ Institute of Geography and Spatial Management, Jagiellonian University, Gronostajowa 7, 30-387 Cracow, Poland

⁵ W. Szafer Institute of Botany, Polish Academy of Sciences, Lubicz 46, 31-512 Cracow, Poland

* Corresponding author. Email: b.krzewicka@botany.pl

Abstract

The diversity and distribution of lichen species were investigated in recently deglaciated areas of the borderland between Sørkapp Land and Torell Land (southeastern Spitsbergen, Svalbard). A total of 15 sites representing various habitat types specific to the area were evaluated. Sampling sites were characterized by a very diverse composition of lichens and species richness ranging from as few as two species to as many as 53. None of the species was ubiquitous among the investigated sampling sites; conversely, most were recorded only once or twice indicating a high heterogeneity in species distribution. Eighty species are reported for the first time from southeastern Spitsbergen. The terricolous lichen *Verrucaria xyloxena* is reported for the first time from the Svalbard archipelago. The influence of the selected abiotic and biotic environmental factors on the occurrences and distributions of lichen species is discussed in this paper.

Keywords

Arctic; Svalbard; Sørkapp Land; Torell Land; lichenized fungi; spontaneous succession; ice-free areas

Introduction

Spitsbergen is the largest island of the Svalbard archipelago in the Norwegian Arctic. The southeastern part of the island encompasses the mountainous areas of the borderland between Sørkapp Land and Torell Land (Fig. 1) that sharply descend to the coast of the Barents Sea. This part of Spitsbergen is characterized by a much colder climate with more sunshine and lower humidity compared to that in the western coast of the island [1]. Weather conditions, e.g., insolation, wind direction, and near-ground temperature are significantly affected by the local orography [2]. The harsh climate is primarily the result of strong and gusty winds from the east, the presence of the cold East Spitsbergen Current, and extensive inland glaciation [3]. Consequently, the area experiences a very short growing season and its soils are commonly poorly developed. The landscape is mostly barren and devoid of continuous vegetation, which is limited only to few small "oases" [4,5]. The limited vegetation and dominance of cryptogams, mainly lichens and mosses, is typical for the high Arctic polar deserts [3,6].

distribution of lichens in recently deglaciated areas of southeastern Spitsbergen. Acta Soc Bot Pol. 2018;87(4):3596. https://doi.org/10.5586/ asbp.3596

Digital signature

This PDF has been certified using digital signature with a trusted timestamp to assure its origin and integrity. A verification trust dialog appears on the PDF document when it is opened in a compatible PDF reader. Certificate properties provide further details such as certification time and a signing reason in case any alterations made to the final content. If the certificate is missing or invalid it is recommended to verify the article on the journal website. During the Little Ice Age, the area was almost entirely covered by glaciers [5,7]. However, from the beginning of the twentieth century, it has experienced rapid changes in climate and intense deglaciation [8–10]. Glaciers covered 129 km² (83%) of the study area in 1900 and their coverage had been reduced to only 73 km² (47% of the area) by 2016 (data based on Wassiliew [7] and Copernicus Sentinel satellite images from 2016). A completely new landscape was created in vast areas, which were relatively suddenly freed of ice. New landforms, progressive soil-forming processes, and changing water relations have accelerated a spontaneous succession process in the last few decades [5].

New landforms, gradual soil development and changing water relations result in the relaxation of environmental constraints and the development of a variety of ice-free habitats suitable for the existence of a terrestrial biota. These habitats are colonized by different groups of organisms, including cyanobacteria, lichens, bryophytes, and vascular plants, thus, providing excellent opportunities for investigating environmental changes and ecosystem development processes during a relatively short period [11-13]. However, compared to the western coast of Sørkapp Land, our study area is much less accessible and covered with pack-ice during most of the year. The knowledge of the area's ecosystems and how they have or might have changed is very limited, because of the difficulties associated with performing field studies. Studies of the initial vegetation succession processes in the northeastern Sørkapp Land were performed as recently as 2005 [3]. During the first expedition, only 48 lichen species were recorded [14]; for comparison, ca. 200 species of lichens were reported from the western part of Sørkapp Land [15-18], whereas a total of 742 species are known from the entire Svalbard archipelago [6]. Detailed knowledge on the occurrence and species richness of lichen on the east coast of Spitsbergen is relatively limited, because of the remoteness and low accessibility of the region.

The main purpose of our study was to obtain a clear idea of the current diversity of lichen in this poorly investigated but rapidly changing region. Moreover, to provide insights into the factors controlling species distribution and lichen diversity, we analyzed spatial patterns of species richness and distribution in relation to different types of deglaciated habitats that are typical for the southeastern Spitsbergen.

Material and methods

Field survey and sampling

The Fieldwork and sampling were carried out in July and August 2016 during a research expedition organized by the Institute of Geography and Spatial Management of Jagiellonian University as part of the project "Southeastern Spitsbergen landscape-seascape and biodiversity dynamics under current climate warming".

A total of 15 sites (Fig. 1) were surveyed:

- 1. Northern slopes of the Ostrogradskijfjella mountain massive: $\lambda = 16^{\circ}53'09.7''$ E, $\phi = 77^{\circ}02'13.3''$ N (Fig. 2A);
- 2. Peripheries of the Sykorabreen glacier: $\lambda = 17^{\circ}03'51.2''$ E, $\varphi = 77^{\circ}02'15.2''$ N;
- Eastern slopes of the Kamtoppane mountain: λ = 17°10′21.8″ E, φ = 77°01′01.5″ N (Fig. 2B);
- 4. Fore-fields of the Bevanbreen glacier: $\lambda = 17^{\circ}13'02.4''$ E, $\varphi = 77^{\circ}00'08.1''$ N (Fig. 2C);
- 5. Fore-fields close to the front of the Bevanbreen glacier: $\lambda = 17^{\circ}12'51.7''$ E, $\varphi = 76^{\circ}59'56.8''$ N;
- 6. Western slopes of the Geologtoppen mountain: $\lambda = 17^{\circ}10'30.2'' \text{ E}, \varphi = 76^{\circ}58'52.4'' \text{ N};$
- 7. Foot of the Geologtoppen mountain: $\lambda = 17^{\circ}15'35.8''$ E, $\varphi = 76^{\circ}59'19.0''$ N;
- 8. Foot of the Tvillingtoppen mountain: $\lambda = 17^{\circ}16'38.2'' \text{ E}, \varphi = 76^{\circ}58'41.9'' \text{ N}$ (Fig. 2D);
- 9. Eastern slopes of the Tvillingtoppen mountain: $\lambda = 17^{\circ}15'49.8'' \text{ E}$, $\varphi = 76^{\circ}58'42.6'' \text{ N}$ (Fig. 2E);
- 10. Summit of the Tvillingtoppen mountain: $\lambda = 17^{\circ}14'57.5''$ E, $\varphi = 76^{\circ}58'35.0''$ N;
- 11. Slopes above the former lake Davislaguna: $\lambda = 17^{\circ}16'07.7''$ E, $\varphi = 76^{\circ}58'07.5''$ N;
- 12. Summit of the Hedgehogfjellet mountain: $\lambda = 17^{\circ}14'58.9''$ E, $\varphi = 76^{\circ}57'52.0''$ N (Fig. 2F);

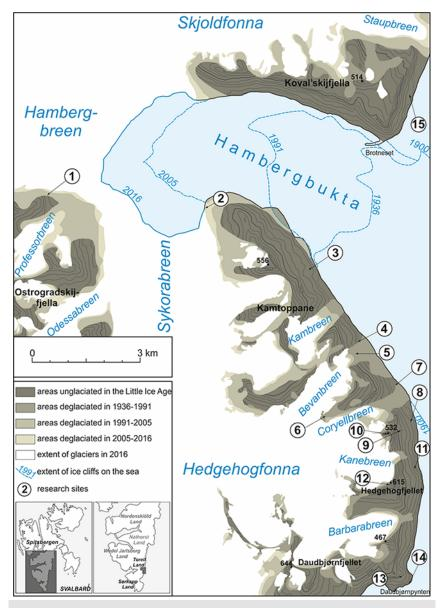


Fig. 1 Map of northeastern Sørkapp Land (Spitsbergen) showing locations of the sampling sites and the extent of glaciers in 1900, 1936, 1991, 2005, and 2016.

- 13. Vicinity of the Daudbjørnpynten headland: $\lambda = 17^{\circ}15'35.2'' \text{ E}, \varphi = 76^{\circ}56'26.5'' \text{ N}$ (Fig. 2G);
- 14. The Daudbjørnpynten headland: $\lambda = 17^{\circ}15'40.3''$ E, $\varphi = 76^{\circ}56'22.1''$ N;
- 15. Coast at the foot of the Koval'skijfjella mountain ridge: $\lambda = 17^{\circ}17'17.0''$ E, $\varphi = 77^{\circ}03'37.0''$ N (Fig. 2H).

The selected sites represented a broad range of arbitrarily determined habitats differing in physiognomic types of tundra, geomorphology, and microclimate. Their brief characteristics are provided in Tab. 1.

Species identification

Identification in the field was practiced only when taxonomically nonproblematic specimens were concerned. However, specimens of all the observed taxa were collected for detailed taxonomic evaluation in the laboratory. The collected specimens were identified using routine microscopic and laboratory techniques based on the following keys and taxonomic treatments: Thomson [19,20], Brodo et al. [21], Øvstedal et al. [6], Smith et al. [22], and Wirth [23]. In addition, chemical analyses of lichen substances were also




Fig. 2 General view of selected sampling sites. (A) Northern slopes of the Ostrogradskijfjella mountain massive (site No. 1); (B) eastern slopes of the Kamtoppane mountain (site No. 3); (C) fore-fields of the Bevanbreen glacier (site No. 4); (D) foot of the Tvillingtoppen mountain (site No. 8); (E) eastern slopes of the Tvillingtoppen mountain (site No. 9); (F) summit of the Hedgehogfjellet mountain (site No. 12); (G) vicinity of the Daudbjørnpynten headland (site No. 13); (H) coast at the foot of the Koval'skijfjella mountain ridge (site No. 15). Characteristics of sampling sites are provided in Tab. 1.

$\begin{tabular}{ll} Tab. 1 & Location and characteristics of the study sites. \end{tabular}$

| Sampling site | Locality | Brief characteristics of environment |
|------------------|---|---|
| 1 | Northern slopes of the Os- trogradskijfjella mountain massive (Sørkapp Land), 120–160 m a.s.l. | Multisize grained material (from the Hambergbreen glacier's recession at the turn of the twenty-first century), in many places with the dominance of big rocky blocks. A varied mosaic of habitats. Cryosols covered by large patches of mosses (Fig. 2A) are developed in the wettest loamy-and-debris hollows (with dead ice in bedrock). There are Regosols covered by small mosses clumps and single vascular plants (mainly <i>Saxifraga caespitosa</i> , <i>S. cernua</i> , <i>Cerastium arcticum</i>) at the drier rocky-and-debris bedrock. Extremely dry and poor habitats are formed by boulders with epilithic lichens. |
| 2 | Peripheries of the Sykorabreen glacier (Sørkapp Land), 10–15 m a.s.l. | Multisize grained material (from the Sykorabreen glacier's recession in the period 2005–2016), with the dominance of fine-grained material, mainly sandy or clayey, with muddy patches. Very moist habitats due to dead ice in bedrock. Noticeable beginnings of the development of soils and vegetation, but very poor in species. |
| 3 | Eastern slopes of the Kam- toppane mountain (Sørkapp Land), 45–60 m a.s.l. | Multisize grained material of the former lateral moraine of the Hambergbreen gla- cier (recessed at the beginning of the 20th century) dropping down very steeply to the coast. There are individual depressions with periodically small lakes in places. Shallow soils (mainly Regosols). Patches of mosses are in humid places. Succession of single vascular plants (e.g., <i>Saxifraga caespitosa, S. nivalis, Cerastium arcticum,</i> <i>Papaver dahlianum, Draba</i> sp.) is visible on a dry fine-grained bedrock. Lichens only grow on rock debris (Fig. 2B). |
| 4 | Fore-fields of the Bevan- breen glacier (Sørkapp Land), 1–4 m a.s.l. | Coastal plain and fore-field of the Bevanbreen glacier shaped since 1936, after the glacier's recession. Fine-grained moraine material, washed (and episodically flooded) by melt-water flowing from the aforementioned glacier's tongue. The landscape is varied by hollows with fine-grained (silty or clayey) material and small hills of ground moraine (glacial till) with poor ornithogenic fertilization (they are used as observation points by Arctic skuas <i>Stercorarius parasiticus</i>). Suc- cession of tundra vegetation (Fig. 2C) with mosses, lichens, and clumps of vascular plants (e.g., <i>Puccinella vahliana</i> , <i>Oxyria dygina</i>). The lowest parts are sporadically flooded by the sea during storms. |
| 5 | Fore-fields close to the front of the Bevanbreen glacier (Sørkapp Land), 65–75 m a.s.l. | Rampart of the Bevanbreen glacier's front moraine formed during the last 25–30 years. It is composed of mixed-up multisize grained rock crumbs with the dominance of coarse-grained material. Significantly diverse morphology (hills and hollows) determines variable humidity conditions. |
| 6 | Western slopes of the Geologtoppen mountain (Sørkapp Land), 475–480 m a.s.l. | Gentle slope of the Geologtoppen massif, exposed to the west, covered by coarse- grained layer of debris, dry. Lack of soil. Very poor habitat. |
| 7 | The foot of the Geologtop- pen mountain (Sørkapp Land), 2–25 m a.s.l. | Fore-field of the Coryellbreen glacier built of glacifluvial and marine material, systematically superimposed by a glacifluvial cone. Many hills of ground moraine and a large lateral moraine ridge are on the edge of this site. The lowest parts are sporadically flooded by sea water. A varied mosaic of habitats. Very moist patches in the bottom of the periodically flooded lake and loamy moraine depressions are covered by lush mosses and in some places by vascular plants (mainly <i>Puccinella vahliana</i>). There is a complete lack of vegetation on the dry and gravel bedrock. |
| 8 | The foot of the Tvillingtop- pen mountain (Sørkapp Land), 25–40 m a.s.l. | Former lateral moraine of the Hambergbreen glacier, from the beginning of the twentieth century, built of multisize grained material (mainly debris and small rocky blocks) with dead ice mostly already melted in bedrock (Fig. 2D). Very dry. Slow development of soils (Regosols) covered by clumps of vegetation with mosses and vascular plants (mainly <i>Luzula confusa</i>). |
| 9 | Eastern slopes of the Tvil- lingtoppen mountain (Sørkapp Land), 110–225 m a.s.l. | Wide flattening of the Tvillingtoppen slope which passes up into the high (almost vertical) rock wall exposed to the east. On the surface, a thick cover of rock rubble of various fractions, from silt to large rocky blocks (Fig. 2E). Very dry, soil-forming processes are very slow. Individual bundles of mosses grow in the hollows and rock crevices. Epilithic lichens dominate. More luxuriant vegetation grows only in a few patches, near the rock walls with very small bird colonies. |
| 10 | Summit of the Tvillingtop- pen mountain (Sørkapp Land), 525–532 m a.s.l. | High-located slope of the Tvillingtoppen massif, exposed to the west, covered by dusty and fine-grained debris weathering material. Dry and lack of soils. Very poor habitat, only with epilithic lichens. |

Tab. 1 Continued

| Sampling site | Locality | Brief characteristics of environment |
|------------------|---|---|
| 11 | Slopes above the former lake Davislaguna (Sørkapp Land), 35–85 m a.s.l. | Steep rock-waste talus cone at the foot of the Hedgehogfjellet massif, which passes up into the vertical rock wall exposed to the east. There are visible development of soils (Lithic Leptosols, Regosols) and succession of vascular plants (mainly <i>Ce-</i> <i>rastium arcticum, Saxifraga cernua, Oxyria dygina</i>) in the rock crevices and silty- loamy hollows. Weak ornithogenic fertilization. |
| 12 | Summit of the Hedgehog- fjellet mountain (Sørkapp Land), 600–615 m a.s.l. | Narrow mountain ridge covered with a layer of the weathered rock debris (a boulder-field), mainly with small and medium-size rocky blocks (Fig. 2F). Only epilithic vegetation (mainly lichens). |
| 13 | Vicinity of the Daudbjørn- pynten headland (Sørkapp Land), 45–145 m a.s.l. | Wide valley and concave slope flattening which form an extensive Arctic oasis, unglaciated during the Little Ice Age. There are steep slopes with bird colonies above them. The rocky-weathered cover with well-developed soils (Histosols, Regosols) dominates there. Very strong fertilization from bird colonies (<i>Alle alle</i> and <i>Cepphus grylle</i>). The variability of soil moisture affects the diversity of habitats (Fig. 2G). A very well developed moss-lichen tundra (mainly with <i>Aulacomnium turgidum</i>), with a significant share of vascular plants (mainly <i>Salix polaris, Saxifraga rivularis, Poa alpina, Papaver dahlianum</i>), grows on very wet places. In drier places, an increase of ground lichens is visible, and <i>Luzula confusa</i> dominates among vascular plants. Numerous epilithic lichens grow on large rocky blocks. |
| 14 | The Daudbjørnpynten head- land (Sørkapp Land), 0–2 m a.s.l. | The foot of the sea cliff with a narrow beach, varied by large rocky blocks. The area is very often destroyed and flooded by sea waves during storms. |
| 15 | Coast at the foot of Koval'skijfjella mountain ridge (Torell Land), 25–30 m a.s.l. | Multisize grained material of the former lateral moraine of the Hambergbreen glacier with a well-developed soil and relatively high humidity of bedrock (melting dead ice). Luxuriant moss-lichen tundra (Fig. 2H) with a large share of vascular plants (e.g., <i>Oxyria dygina, Ranunculus pygmaeus, Cochlearia groenlandica, Poa alpina</i>). Intensive ornithogenic fertilization by multithousand bird colonies (mainly <i>Uria lomvia</i> and <i>Larus hyperboreus</i>). |

conducted when necessary and according to the method summarized by Orange et al. [24]. Taxonomic classification and nomenclature follow the Index of Fungorum [25] and MycoBank [26]. The collected specimens were deposited in the herbarium of the W. Szafer Institute of Botany, Polish Academy of Sciences in Cracow (KRAM-L).

Habitat variability

To evaluate the degree of habitat environmental variability across sampling sites, the following ten factors were estimated using a 4-grade scale. The environmental characteristics were estimated based on the field observations, available topographic maps, and published data [3,4,14], and are summarized in Tab. 2. Selected factors and their scalings are provided below:

- Time since deglaciation (Ice-1: ca. 30–50 years; Ice-2: ca. 60–80 years; Ice-3: over 100 years; Ice-4: not glaciated during the Little Ice Age);
- Distance from the shoreline (Dis-1: 0–10 m, direct impact of sea waves, strong abrasion, and material accumulation; Dis-2: 10–100 m, moderate impact of waves and seawater; Dis-3: 100–500 m, low impact of waves, humid air supply only; Dis-4: >500 m, no direct impact of waves);
- Elevation (Alt-1: up to 5 m a.s.l.; Alt-2: 5–150 m a.s.l; Alt-3: 150–500 m a.s.l.; Alt-4: >500 m a.s.l.);
- Substrate texture (Sub-1: sand and fine gravel; Sub-2: thick gravel and small rock blocks; Sub-3: massive rock blocks; Sub-4: substrate with highly variable texture);
- Intensity of geomorphological processes (Geo-1: no visible changes; Geo-2: small intensity of changes mostly due to wind and frost movements; Geo-3: intensive changes due to destructive hydrological impacts and mass movements; Geo-4: very strong and notorious changes);

Tab. 2 Environmental characteristics of the study sites.

| Sampling site | Locality | Habitat variability |
|------------------|--|--|
| 1 | Northern slopes of the Ostrogradskijfjella mountain massive | Ice-1, Dis-4, Alt-3, Sub-4, Geo-2, Veg-2, Cov-2, Fer-2, Moi-3, Win-2 |
| 2 | Periphery of the Sykorabreen glacier | Ice-1, Dis-2, Alt-2, Sub-1, Geo-2, Veg-1, Cov-1, Fer-1, Moi-4, Win-2 |
| 3 | Eastern slopes of the Kamtoppane mountain | Ice-3, Dis-3, Alt-2, Sub-4, Geo-2, Veg-2, Cov-1, Fer-1, Moi-2, Win-3 |
| 4 | Fore-fields of the Bevanbreen glacier | Ice-2, Dis-2, Alt-1, Sub-2, Geo-3, Veg-3, Cov-2, Fer-2, Moi-3, Win-3 |
| 5 | Fore-fields close to the front the Bevan- breen glacier | Ice-1, Dis-3, Alt-2, Sub-4, Geo-2, Veg-2, Cov-1, Fer-1, Moi-3, Win-2 |
| 6 | Western slopes of the Geologtoppen mountain | Ice-2, Dis-4, Alt-3, Sub-2, Geo-2, Veg-1, Cov-1, Fer-1, Moi-1, Win-2 |
| 7 | The foot of the Geologtoppen mountain | Ice-3, Dis-2, Alt-1, Sub-4, Geo-3, Veg-3, Cov-2, Fer-2, Moi-3, Win-3 |
| 8 | The foot of the Tvillingtoppen mountain | Ice-3, Dis-3, Alt-2, Sub-2, Geo-2, Veg-2, Cov-1, Fer-1, Moi-1, Win-3 |
| 9 | Eastern slopes of the Tvillingtoppen mountain | Ice-4, Dis-4, Alt-3, Sub-4, Geo-4, Veg-1, Cov-1, Fer-2, Moi-1, Win-2 |
| 10 | Summit of the Tvillingtoppen mountain | Ice-4, Dis-4, Alt-4, Sub-1, Geo-2, Veg-1, Cov-1, Fer-1, Moi-1, Win-1 |
| 11 | Slopes above the former lake Davislaguna | Ice-4, Dis-3, Alt-2, Sub-4, Geo-3, Veg-3, Cov-2, Fer-3, Moi-2, Win-3 |
| 12 | Summit of the Hedgehogfjellet mountain | Ice-4, Dis-4, Alt-4, Sub-2, Geo-1, Veg-1, Cov-1, Fer-1, Moi-2, Win-1 |
| 13 | Vicinity of the Daudbjørnpynten headland | Ice-4, Dis-3, Alt-2, Sub-2, Geo-2, Veg-4, Cov-4, Fer-4, Moi-4, Win-4 |
| 14 | The Daudbjørnpynten headland | Ice-4, Dis-1, Alt-1, Sub-3, Geo-4, Veg-1, Cov-1, Fer-1, Moi-2, Win-3 |
| 15 | Coast at the foot of the Koval'skijfjella mountain ridge | Ice-3, Dis-3, Alt-2, Sub-4, Geo-1, Veg-4, Cov-4, Fer-4, Moi-4, Win-4 |

Abbreviations: (*i*) Ice – time since glacier retreat; Dis – distance to the sea coast; Alt – elevation; Sub – substrate texture; Geo – intensity of geomorphological processes; (*ii*) Veg – dominant type of vegetation; Cov – vegetation cover; Fer – ornithogenic fertilization intensity; Moi – moisture; Win – wind exposure. For class descriptions see "Material and methods".

- Dominant vegetation (Veg-1: cryptogams only; Veg-2: mainly cryptogams, vascular plants rare; Veg-3: cryptogams with scattered patches of vascular plants; Veg-4: lush arctic tundra with a high proportion of vascular plants);
- Vegetation cover (Cov-1: 0-25%; Cov-2: 25-50%; Cov-3: 50-75%; Cov-4: 75-100%);
- Ornithogenic fertilization intensity (Fer-1: no ornithogenic impacts; Fer-2: low fertilization; Fer-3: moderate fertilization; Fer-4: strong fertilization);
- Moisture content (Moi-1: very dry; Moi-2: dry; Moi-3: wet; Moi-4: very wet);
- Wind exposure (Win-1: windless; Win-2: small; Win-3: large; Win-4: strong winds).

Species occurrences across habitat classes

Seriation of an absence–presence (0/1) matrix using the algorithm described by Brower and Kile [27] was used to analyze the occurrences of lichen species across particular habitat classes. A constrained optimization algorithm was applied and all recorded species were included in seriation. In addition, the number of species in all habitat classes was calculated to reveal differences in species richness between the classes and to determine the direction of changes in biodiversity.

Results

A total of 114 lichen species (γ diversity) were recorded in 14 of the 15 study sites. The site containing no lichen species (i.e., site No. 14, which is regularly modified by the

sea) was excluded from further consideration. The complete list of species and their distribution across the sites are provided in Tab. 3. Species richness (a diversity) was highly variable among sites and ranged from (0) 2 to 53 species (mean $\pm SD = 21.5$ \pm 13.2), although sites most commonly exhibited richness in the range of 18 to 31 species (50% of sites). Only two sites were characterized by a greater number of lichen species: site No. 15 at the foot of the Koval'skijfjella mountain ridge in Torell Land (39 species) and site No. 13 in the vicinity of the Daudbjørnpynten headland (53 species). Both sites had similar habitat conditions; however, they differ in terms of glacier retreat (Tab. 1, Tab. 2). At present, these two localities have a well-developed soil that is covered by moss-lichen tundra and host a diverse flora of vascular plants (e.g., Oxyria digyna, Poa alpina, Papaver dahlianum, Salix polaris, Saxifraga rivularis, Cochlearia groenlandica, Luzula confusa, Draba sp.). The lichens at both sites displayed different stages of thalli development ranging from initial to well-developed forms. Species of the genus Umbilicaria were particularly abundant on stone blocks, and dense cushions of terricolous lichens were observed growing on the soil among mosses. Despite the high lichen richness observed at these two sites, only a few species were exclusively recorded, such as Cladonia mitis, C. pocillum, Flavocetraria nivalis, and Rhizoplaca melanophthalma. The rest of the species found at these sites were also found at other sampling sites. The site with the smallest number of species (site No. 2) was located on the periphery of the Sykorabreen glacier and was only uncovered in the last decade. Only two species of Stereocaulon were recorded there: Stereocaulon glareosum, found exclusively at this locality, and S. capitellatum, which was also noted at other localities. Their juvenile forms were found on a soil film on stable rock blocks.

Differences in species compositions among the sites (β diversity) were also considerable (Tab. 3). Most species were recorded only once (46 species) or twice (35 species) and none of the species was found at all sampling sites. This indicates high heterogeneity in species distribution. Among the observed species were reputedly rare species, for example, *Staurothele arctica*, which has only been reported in Spitsbergen twice, including in this study, and *Caloplaca tornoënsis*, which has been sporadically recorded from Svalbard. Furthermore, the terricolous lichen *Verrucaria xyloxena* is reported here for the first time from the Svalbard archipelago. Only 10 species were relatively widely distributed in the study area (number of occurrences is shown in parentheses): *Candelariella vitellina* (7), *Cladonia borealis* (7), *Lecanora polytropa* (13), *Lecidea atrobrunnea* (7), *Porpidia tuberculosa* (9), *Rhizocarpon geographicum* (11), *Tremolecia atrata* (13), *Umbilicaria cylindrica* (12), *U. hyperborea* (10), and *U. torrefacta* (7). From the above species, *Lecanora polytropa* and *Tremolecia atrata* are considered to occur frequently across the entire study area, being absent only in extremely harsh habitats, such as areas notoriously flooded by the sea or areas recently freed from ice (see Fig. 3).

Analyses of the seriation graphs (Fig. 3) demonstrate that the aforementioned common species occurred across most of the sampling sites, suggesting they exhibit wide ecological tolerances. Similarly, some of the more uncommon lichens also demonstrate a tolerance of variation in some environmental factors. These species were observed in habitats spanning all the scale degrees of the specified habitat factor. *Cladonia macroceras* occurred in habitats of all four classes of Veg factor, *Ionaspis lacustris* in habitats of all classes of Alt, Sub, Veg, Cov, Moi, and Win factors, *Lecidea auriculata* in habitats of all classes of Ice, Sub, Moi, and Win, *Psilolechia lucida* in habitats of all classes of Ice, *Stereocaulon capitellatum* in habitats of all classes of Ice and Sub, *Umbilicaria arctica* in habitats of all classes of Ice, Veg, Cov, Fer, and Moi and *U. virginis* in habitats of all classes of Fer and Moi. Conversely, other species were associated with specific habitat parameters (see Fig. 3).

Most species (90% of listed lichens) were found in habitats 100–500 m from the coast (Dis-3) and at elevations ranging from 5–150 m a.s.l. (Alt-2). None of the lichens was observed at sites directly by the sea (Dis-1) (Fig. 3A). A minute intensity of geomorphological processes (Geo-2) was preferred by 92 lichen species. A stable rocky substrate and substrates of varied textures (Sub-2 and Sub-4) were preferred by almost 100% of the recorded lichens. The more common species and/or terricolous lichens (around 20% of all species) sporadically occurred in habitats whose substrates were classified into the two other substrate categories (Sub-1 and Sub-3). Humidity (Moi) and wind factor (Win) appear to be the least important parameters in determining lichen distribution (Fig. 3B). The amount of time since glacier retreat (Ice) turned out to be an important

| Tab. 3 G – te | Tab. 3Occurrence of lichen species at the sampling sites in the region of nG - terricolous lichen; L - epilithic lichen; 1–15 - sampling sites. | on of northeast | ortheastern Sørkapp Land (southeastern Spitsbergen). Abbreviation and symbols: | and (so | outheas | tern Spi | tsberge: | ı). Abbı | eviatior | and sy | mbols: | • - pres | present; B | - epibr | - epibryophytic lichen; | c lichen |
|------------------|---|-----------------|--|---------|---------|----------|----------|----------|----------|--------|--------|----------|------------|---------------------------------------|-------------------------|----------|
| No. | Species name | Abbrev. | Substrate | 1 | 2 | ŝ | 4 5 | 9 | ~ | 8 | 6 | 10 | 11 | 12 | 13 14 | 4 15 |
| 1 | Acarospora badiofusca (Nyl.) Th. Fr. | Aca bad | L | | | | | | | | • | | | | | |
| 2 | Acarospora molybdina (Wahlenb.) A. Massal. | Aca mol | L | | - | _ | _ | | | | | | | - | • | - |
| ŝ | Acarospora rugulosa Körb. | Aca rug | L | | • | • | • | | | | | | | · · · · · · · · · · · · · · · · · · · | • | • |
| 4 | Acarospora sinopica (Wahlenb.) Körb. | Aca sin | L | | - | | • | | | | • | | | - | - | |
| ß | Acarospora veronensis A. Massal. | Aca ver | L | | | | | | | • | | | | | | |
| 9 | Acarospora verruciformis H. Magn. | Aca verr | L | | | • | | | | | | | • | | | |
| 4 | Amandinea coniops (Wahlenb.) M. Choisy | Ama con | L | | | | | • | | | | | | | | |
| 8 | Arthrorhaphis alpina (Schaer.) R. Sant. | Art alp | IJ | | - | • | - | | | | | - | - | | • | |
| 6 | Arthrorhaphis citrinella (Ach.) Poelt | Art cit | G | | | • | | | | | | | | | • | |
| 10 | Aspicilia circularis (H. Magn.) Oxner | Asp cir | L | | | | | | | | | | | | | • |
| 11 | Aspicilia culicis (Lynge) Thomson | Asp cul | L | | | • | | • | | | | | | | | |
| 12 | Aspicilia mashiginensis (Zahlbr.) Oxner | Asp mas | L | • | - | • | • | | | | | | | - | | - |
| 13 | Bacidia bagliettoana (Massal. & de Not.) Jatta | Bac bag | В | | | | | | | | | | | | | • |
| 14 | Baeomyces rufus (Huds.) Rebent. | Bae ruf | Ŀ | | | | | | | | | | | • | • | |
| 15 | Bellemerea subsorediza (Lynge) R. Sant. cf. | Bel sub | L | | | | | | | | | | • | • | | |
| 16 | Buellia insignis (Naeg. ex Hepp) Th. Fr. | Bue ins | В | | | | | | | | | | | | • | • |
| 17 | Caloplaca exsecuta (Nyl.) Dalla Torre & Sarnth. | Cal exs | L | | | | | | | | | • | | | | |
| 18 | Caloplaca tornoënsis H. Magn. | Cal tor | В | | | | | | | | | | | • | | |
| 19 | Candelariella aurella (Hoffm.) Zahlbr. | Can aur | L | | | | | | | | | | | • | | • |
| 20 | Candelariella vitellina (Ehrh.) Müll. Arg. | Can vit | L | | | • | • | | | | | | • | • | • | • |
| 21 | Cetraria ericetorum Opiz | Cet eri | Ŀ | | | | | | | | | | | | • | |
| 22 | Cetraria islandica (L.) Ach. | Cet isl | Ŀ | | | | | | | | | | | | • | • |
| 23 | Cetraria islandica ssp. crispiformis | Cet cri | IJ | | | | | | | | | | | | • | |
| 24 | Cetraria nigricans (Retz.) Nyl. | Cet nig | ß | | | | | | | | | | | | • | |
| 25 | Circinaria caesiocinerea (Nyl.) A. Nordin, S. Savic & Tibell | Cir cae | L | | | | | | | | | | • | | | |
| 26 | Cladonia borealis S. Stenroos | Cla bor | Ŀ | | | • | • | | • | • | • | | | | • | • |
| 27 | Cladonia chlorophaea (Flörke) Spreng. | Cla chl | U | | | | | | | • | | | | | • | |
| 28 | Cladonia macroceras (Delise) Hav. | Cla mac | IJ | | | | • | | | • | | | | | • | • |
| 29 | Cladonia macrophyllodes Nyl. | Cla des | IJ | | | - | • | | | | | | | | | |

| No. | Species name | Abbrev. | Substrate | 1 | 7 | 3 | 4 | 5 6 | 7 | 8 | 6 | 10 | 11 | 12 | 13 | 14 |
|-----|--|---------|-----------|---|---|---|---|-----|---|---|---|----|----|----|----|----|
| 30 | Cladonia mitis Sandst. | Cla mit | Ð | | | | | | | | | | | | . | |
| 31 | Cladonia pocillum (Ach.) O. J. Rich. | Cla poc | G/B | | | | - | _ | | - | - | | | | • | |
| 32 | Cladonia pyxidata (L.) Hoffm. | Cla pyx | Ð | | | - | | | | | | | | | | |
| 33 | Cladonia stricta (Nyl.) Nyl. | Cla str | G | | - | - | - | | - | • | - | | | | • | |
| 34 | Cladonia subulata (L.) Wigg. | Cla sub | G | | | • | _ | | - | | - | | | | | |
| 35 | Flavocetraria nivalis (L.) Kärnefelt & Thell | Fla niv | G | | | | | | | | | | | | • | |
| 36 | Fuscidea gothoburgensis (H. Magn.) Wirth & Vězda | Fus got | Г | | - | | - | - | - | | | | | • | • | |
| 37 | Gowardia nigricans (Ach.) Halonen, Myllys | Gow nig | Ð | | - | - | - | | - | | - | | | | • | |
| 38 | Ionaspis lacustris (With.) Lutzoni | Ion lac | L | • | | | _ | | • | | | • | | • | | |
| 39 | <i>Lecanora handelii</i> Steiner | Lec han | L | • | | | | | | | | | | | | |
| 40 | Lecanora intricata (Ach.) Ach. | Lec int | Г | | | • | | | | | • | | • | | | |
| 41 | Lecanora polytropa (Hoffin.) Rabenh. | Lec pol | L | • | | • | • | • | • | • | • | • | • | • | • | |
| 42 | | Lec tor | Г | | | | | | | | | | | | • | |
| 43 | Lecidea atrobrunnea (Ram. ex Lam. & DC) Schaer. | Lec atr | L | • | | • | • | • | | | • | | • | | | |
| 44 | Lecidea auriculata Th. Fr. | Lec aur | L | | | • | 5 | • | | | • | • | | | • | |
| 45 | Lecidea confluens (Web.) Ach. | Lec con | Г | | | • | | | | | | | | | | |
| 46 | Lecidea lapicida (Ach.) Ach. | Lec lap | Г | | | | | • | | • | • | | | | | |
| 47 | Lecidea plana (J. Lahm) Nyl. | | L | | | | | | | | • | | | | • | |
| 48 | Lecidea tessellata Flörke | | L | | | | | | | | | | • | | | |
| 49 | Lecidella effugiens (B. Nilsson) Knoph & Hertel | Lec eff | L | | | | | | | | • | | | | | |
| 50 | Lecidoma demissum (Rutstr.) G. Schneid. & Hertel | Lec dem | В | | | | | | | | | | | | | |
| 51 | Lepraria eburnea J. R. Laundon | | В | | | | | | | | | | | | • | |
| 52 | Lepraria neglecta (Nyl.) Lettau | | В | | | • | | | | | • | | | • | • | |
| 53 | Lepraria rigidula (de Lesd.) Tønsberg | | ß | | | | | | | | | | | • | • | |
| 54 | Lepraria svalbardensis Tonsberg | Lep sva | Ð | | | | | | | | • | | | | | |
| 55 | Micarea incrassata Hedl. | Mic inc | В | | | | | | | | | | | | | |
| 56 | Myriospora smaragdula (Wahlenb.) Nägeli ex Uloth | Myr sma | L | | | | | | | • | | | | | | |
| 57 | Ochrolechia androgyna (Hoffm.) Arnold | Och and | B/G | | | • | • | | | | | | | | | |
| 58 | Ochrolechia frigida (Sw.) Lynge | Och fri | B/G | | | • | | | | | | | | • | • | |
| 59 | Orphniospora moriopsis (Massal.) D. Hawksw. | Orp mor | L | | | | | • | | | | | | | • | |

| No. | Species name | Abbrev. | Substrate | 1 | 7 | ŝ | 4 5 | 9 | ~ | × | 6 | 10 | 11 | 17 | 13 | 14 |
|-----|---|---------|-----------|---|---|---|-----|---|---|---|---|----|----|----|----|----|
| 60 | Parmelia saxatilis (L.) Ach. | Par sax | в | | | | | | | | | | | | • | |
| 61 | Peltigera canina (L.) Willd. | Pel can | IJ | | | | | | | | | | | | • | |
| 62 | Peltigera malacea (Ach.) Funck. | Pel mal | IJ | | | | | | | | | | | | | |
| 63 | Phaeophyscia endococcina (Körb.) Moberg | Pha end | L | | | | | | | | | | | | | |
| 64 | Phaeophyscia nigricans (Flörke) Moberg | Pha nig | L/B | | | | • | | | | | | | | | |
| 65 | Physcia caesia (Hoffm.) Fürnr. | Phy cae | L | | | | • | | | | | | | | • | |
| 66 | Physcia dubia (Hoffm.) Lettau | Phy dub | L | - | - | _ | • | | | - | | | | - | | |
| 67 | Physcia tenella (Scop) DC. | Phy ten | L | - | | - | | | | | | | | | • | |
| 68 | Polyblastia septentrionalis Lynge | Pol sep | L | • | • | - | | | | | - - - - - - - - - - - - - - - - - - - | | | | | |
| 69 | Polysporina simplex (Davies) Vězda | Pol sim | L | | | • | | _ | | | | | | | | |
| 70 | Porpidia flavocruenta Fryday & Buschbom | Por fla | L | | | • | | • | | | | | | | | |
| 71 | Porpidia melinodes (Körb.) Hertel | Por mel | L | | | | | | | | | | | • | | |
| 72 | Porpidia thomsonii Gowan | Por tho | L | - | - | | - | - | - | • | | | | - | | |
| 73 | Porpidia tuberculosa (Sm.) Hertel & Knoph | Por tub | L | • | - | • | • | - | • | • | • | | | • | • | |
| 74 | Pseudephebe minuscula (Nyl.) Brodo & D. Hawksw. | Pse min | L/G | | | | | | | | | | | | • | |
| 75 | Pseudephebe pubescens (L.) M. Choisy | Pse pub | L/G | | | | | | | | | | | • | • | |
| 76 | Psilolechia lucida (Ach.) M. Choisy | Psi luc | L | | | • | • | • | | • | • | | | | | |
| 77 | Rhizocarpon atroflavescens Lynge | Rhi atr | L | | | | | | | • | | | | | | |
| 78 | Rhizocarpon copelandii (Körb.) Th. Fr. | Rhi cop | L | | | | | | | | • | | | | | |
| 79 | Rhizocarpon eupetraeum (Nyl.) Arnold | Rhi eup | L | | | | | | | • | • | | | • | | |
| 80 | Rhizocarpon expallescens Th. Fr. | Rhi exp | L | • | | | | | | • | | | | | | |
| 81 | Rhizocarpon geminatum Körb. | Rhi gem | L | | | | | • | | | | | | | | |
| 82 | Rhizocarpon geographicum (L.) DC. | Rhi geo | L | | | • | • | • | • | • | • | • | | • | • | |
| 83 | Rhizocarpon hochstetteri (Körb.) Vainio | Rhi hoc | L | | | | | | | • | | • | | | • | |
| 84 | Rhizocarpon inarense (Vain.) Vain. | Rhi ina | L | | | | | | | • | | | | | | |
| 85 | Rhizocarpon intermediellum Räsänen | Rhi int | L | | | | | | | • | • | | | | | |
| 86 | Rhizocarpum polycarpum (Hepp) Th. Fr. | Rhi pol | L | • | | | | | | | | | | | | |
| 87 | Rhizoplaca melanophthalma (Ram.) Leuckert & Poelt | Rhi mel | Г | | | | | | | | | | | | • | |
| 88 | Sphaerophorus globosus (Huds.) Vainio | Sph glo | IJ | | | | | • | | | | | | | • | |
| 89 | Staurothele arctica Lynge | Sta arc | <u> </u> | | | | | | | | | | | | , | |

| No. | Species name | Abbrev. | Substrate | 1 | 7 | 3 | 4 | Ŋ | 9 | 7 | × | 6 | 10 | 11 | 12 | 13 | 14 | 15 |
|-------|---|---------|-----------|----|---|----|----|----|----|---|----|----|----|----|----|----|----|----|
| 90 | Stereocaulon alpinum Laur. | Ste alp | IJ | | | | • | | | | • | | | | | | | |
| 16 | Stereocaulon arcticum Lynge | | L | | | | | • | | | | | | | | | | |
| 92 | Stereocaulon botryosum Ach. em. Frey Ste | Ste bot | L | | | • | • | | | | | | | | | | | |
| 93 | Stereocaulon capitellatum H. Magn. | Ste cap | IJ | • | • | | • | • | | • | - | | | • | | - | | |
| 94 | Stereocaulon glareosum (Savicz) H. Magn. | Ste gla | IJ | | • | | | | | | - | | | | | - | | |
| 95 | Stereocaulon rivulorum H. Magn. | Ste riv | IJ | | | • | | • | | | | | | | | • | | • |
| 96 | Tremolecia atrata (Ach.) Hertel | Tre atr | L | • | | • | • | • | • | • | • | • | • | • | • | • | | • |
| 97 | Umbilicaria aprina Nyl. | Umb apr | Г | | | | | • | | | - | | | | | • | | |
| 98 | Umbilicaria arctica (Ach.) Nyl. Uı | Umb arc | L | | | • | • | • | • | | - | | | • | | • | | |
| 66 | Umbilicaria crustulosa (Ach.) Frey | Umb cru | L | | | • | | • | - | | - | | | | | | | |
| 100 | Umbilicaria cylindrica (L.) Delise UJ | Umb cyl | L | • | | • | • | • | • | • | • | • | | • | • | • | | • |
| 101 | Umbilicaria decussata (Vill.) Frey | Umb dec | Г | | | | | | • | | - | | | | | • | | • |
| 102 | Umbilicaria hyperborea (Ach.) Hoffin | Umb hyp | Г | • | | • | • | • | • | • | • | • | | | | • | | • |
| 103 | Umbilicaria lyngei Scholander | | L | | | | | | • | | | | | | | • | | • |
| 104 | Umbilicaria nylanderiana (Zahlbr.) H. Magn. | Umb nyl | Г | | | | | • | | | - | | | | | - | | |
| 105 | Umbilicaria torrefacta (Lightf.) Schrad. | Umb tor | L | | | • | • | | • | | • | • | | • | • | | | |
| 106 | <i>Umbilicaria vellea</i> (L.) Ach. | | Γ | | | | | | | | | | | • | | | | |
| 107 | Umbilicaria virginis Schaerer Um | Umb vir | Г | | | • | | • | | | | • | | • | | • | | |
| 108 | Usnea sphacelata R. Br. Usn | Usn sph | Г | | | | | | | | | | | | | • | | |
| 109 | Verrucaria sp. V | Ver sp. | Г | | | | | • | | | | • | | | | | | |
| 110 | Verrucaria aethiobola Wahlenb. Ve | Ver aet | Γ | | | • | | | | | | | | | | | | |
| 111 | Verrucaria margacea (Wahlenb.) Wahlenb. Ver | Ver mar | Γ | | | • | | | | | | | | | | | | |
| 112 | Verrucaria xyloxena Norman | Ver xyl | Ŀ | | | | | | | | | | | | | • | | |
| 113 | Xanthoria elegans (Link) Th. Fr. | Xan ele | Γ | | | | | • | | | | | | | | • | | • |
| 114 | Xanthoria sorediata (Vain.) Poelt | Xan sor | L | | | | | | | | | | | | | • | | • |
| Total | | | | 12 | 2 | 31 | 22 | 22 | 18 | 6 | 23 | 24 | 8 | 15 | 19 | 53 | 0 | 39 |
| | | | | | | | | | | | | | | | | | | |

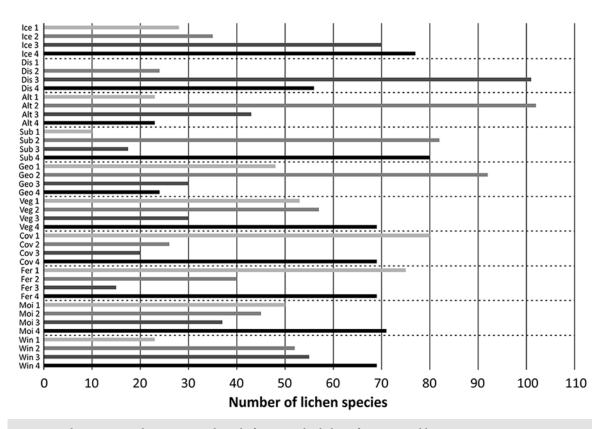
| lce lce | | 2222 | Sub Sub Sub | 6 6 6 6 6 6 6 6 6 6 6 6 6 6 6 6 6 6 6 |
|---|--------------------|-------------------------------|--------------------|---------------------------------------|
| 4004 | 4004 | | 1234 | 1004 |
| Ste arc | Ste gla | Cla des | Cal exs | Cla pyx |
| Aca rug | Phy dub | Ste bot | Rhi hoc | Mic inc Pha end |
| Rhi pol | Ste bot + | Pha nig Pha nig Phy cae | Cet cri | Asp cir |
| Umb cru | Pha nig | Ste alp | Ama con Fus got | Pol sep |
| Rhi exp 💼 💼 | Aca rug | Pse min | Pse min 🕂 | Lec dem 🖷 🚽 |
| Rhi gem | Aca mol | Asp mas | Par sax Bae ruf | Bac bag E |
| Ama con + | Por tho | Ste gla Xan sor | Myr sma | Lep rig |
| Lec atr | Tre atr + | Ver mar | Rhi atr | Och fri |
| Umb apr | Xan ele | Psi luc | Ste alp Cla str | Ste riv |
| Och and Umb cyl | Cla str | Umb vel | Aca ver | Pse pub |
| Rhi geo | Lec pol | Cla bor | Usn sph | Xan ele 🗰 |
| Lec aur Aca sin an an a | Cla pyx | Myr sma | Cet nig Pel can | Cet isl |
| Lec pol | Ste arc | Por tho | Cla des | Umb lyn |
| Asp cul | Cla chl | Ste cap | Phy ten | Fla niv |
| Tre atr | Lec dem | Lec tes | Por mel | Xan sor |
| Ste alp | Cla sub | Cla poc | Cal tor | Sph glo 🖷 🗰 🕂 🕂 |
| Phy dub | Asp cir | Ste arc | Lep rig | Bue ins E |
| Umb arc Hans Ver sp. | Aca verr | Lec tor Bac bag | Cet eri | Aca mol |
| Psi luc | Umb cru | Cla sub | Phy cae | Myr sma |
| Xan ele | Ste riv | Lec con Asp cir | Lec pol | Cla mac |
| Ste riv | Pol sim | Cla mac | Ste cap | Ion lac |
| Por tho | Art alp | Cet eri | Lec aur | Aca ver |
| Asp cir Pol sep | Pel mal | Rhi ina Ver aet | Bel sub | Aca rug |
| Rhi atr | Bue ins | Art alp | Asp cul | Orp mor Cet cri |
| Cla bor — | Lec con Cet nig | Aca ver | Umb dec | Ste gla |
| Lec con Lec lap | Par sax | Ver xyl Cla str | Xan ele | Phy ten |
| Umb tor - | Umb cyl 🕂 🗰 🗰 | Art cit | Asp mas 🕂 🗰 🕂 🗰 | Ver xyl |
| Sph glo | Ver xyl | Umb cru Aca rug | Cet isl | Umb nyl |
| Lec dem | Umb tor | Lep ebu | Cla bor | Cal exs |
| Bac bag — — — — — — — — — — — — — — — — — — — | Myr sma | Mic inc | Och and + | Pel can 🕂 🗰 👘 |
| Umb lyn + | Umb arc + | Cla pyx | Lec lap | Rhi hoc |
| Cla mac | Lec tor Bac bag | Par sax | Umb apr | Rhi gem |
| Orp mor | Mic inc | Pel mal 🕂 | Och fri | Art cit |
| Pel mal | Art cit | Pha end Bue ins | Cla mit Umb tor | Cet eri |
| Fla niv — 🗰 🗰 Pol sim — 🗰 — | Rhi ina | Rhi atr | Bue ins | Lep ebu |
| Umb dec | Rhi atr | Pol sep | Cla poc + | Pse min + |
| Phy cae | Psi luc | Can vit | Art alp | Por fla |
| Art alp Bue ins | Cet eri | Fla niv | Can aur | Ver mar |
| Cla str 🕂 🗰 | Umb apr 🕂 🗰 🕂 | Ion lac | Por tho | Can vit |
| Cla chl | Cir cae | Rhi exp | Por tub | Phy dub |
| Can aur 🕂 🗰 🗰 Rhi eup 🕂 🗰 🗰 | Phy ten | Rhigeo 🗰 🗰 🗰 Lec pol 🖶 🗰 🗰 | Psi luc | Rhi atr |
| Lec int Rhi hoc | Fla niv | Asp cul | Umb lyn + | Ama con |
| Rhi int | Gow nig | Sph glo | Fla niv | Usn sph |
| Aca verr | Can aur | Lec lap | Umb vir - | Lep neg |
| Xan sor | Lec int | Tre atr | Pha nig 🕂 🗰 🗰 | Phy cae |
| Cla mit 🕂 🗰 | Rhi hoc | Umb dec - | Lec atr | Rhi geo 🖉 🖉 🖉 |
| Cla poc | Cet isl | Umb lyn Gow nig | Cla pyx Aca bad | Lec atr |
| Aca mol Phy ten | Sph glo | Umb tor | Aca sin Cla sub | Ste bot |
| Por mel Cal tor | Lec lap | Ver sp. — | Ver mar Ver aet | Aca verr |
| Fus got | Lec pla | Orp mor | Pol sim Rhi cop | Tre atr |
| Rhi cop 🕂 📫 | Umb lyn 🕂 🗰 🗰 | Pse pub | Asp cir 🕂 🖶 | Umb cyl 🗰 🗰 🗰 |
| Cet eri | Rhi exp | Rhi cop | Lec int Lec con | Lec pol |
| Cet cri | Lep rig | Rhi eup | Ste arc | Umb tor |
| Cet nig | Ver sp. | Rhi pol | Aca verr | Aca sin 🕂 🗰 🗰 |
| Lec eff | Och fri | Lec aur 🕂 🗰 🗰 Sta arc 🕂 🗰 | Lec eff Umb cru | Lec int 🕂 🗰 🗰 Lec aur 🕂 🗰 🗰 |
| Lec tor | Aca sin Bel sub | Lec eff | Rhi pol Cir cae | Lec lap |
| Lep rig | Aca bad Cal exs | Lep rig | Lec dem Bac bag | Lec tes Cir cae |
| Pse min 🕂 📕 | Por mel | Lec han | Lec han 🕂 🖶 | Rhi int 🕂 🗰 🕂 🗰 |
| Lep sva | Cal tor | Ama con Bae ruf | Umb nyl Umb vel | Umb vel |
| Bae ruf | Rhi cop Rhi gem | Och fri | Lep sva | Cla des |
| Ver xyl Bel sub | Rhi pol | Bel sub | Ver sp. | Aca bad Rhi cop |
| Par sax Pel can | Lep sva | Por mel Cal tor | Pel mal Pha end | Lec eff |
| | | | | |

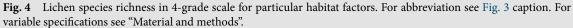
| Veg Veg Veg | 6666 6666 | | Fer Fer | Mo | |
|------------------------|--------------------------|---------------------|---------------------------------------|--------------------------------|--|
| 4 ω α 4 Ste gla 🖶 🕂 | 4 د د د د لاد د د م 4 | Ver aet | ±2004 | Lec lap | → → → → → → → → → → → → → → → → → → → |
| Por mel 🖷 | Ste arc 🖷 🚽 | Por mel | ≣ ++++ | Myr sma 📕 | Cal exs 🖶 🕂 |
| Aca bad 📲 | Aca bad 📲 | Ver mar Cla sub | | Aca bad 🖷 👘 | Cal tor |
| Rhigem Ama con | Myr sma Umb cru | Umb nyl Asp cul | | Rhi ina 📲 | Bel sub 🖶 📕 |
| Lec eff 🖷 🚽 | Aca rug | Pol sim | | Rhi atr 🖷 | Rhigem 🕂 🗰 🕂 |
| Rhi cop Cal exs | Lec eff | Cal tor Umb cru | | Ama con 🗰 | Lec eff - Rhi pol - |
| Cal tor | Ver mar Ama con | Aca rug Lec con | 1 | Rhi cop Cal exs | Lep sva |
| Aca sin 📲 | Ver sp. 🗰 | Ama con | ≣ ++++ | Lep sva 🖷 | Umb cru 🕂 🗰 🕂 |
| Asp cul - | Por mel | Ste gla Aca ver | | Aca ver | Umb nyl Aca sin |
| Rhi int | Cal tor | Cal exs Rhi atr | <u>+++</u> | Lec int 💼 💼 – | Rhi cop |
| Myr sma | Lep sva | Ste arc | ┋┼┼┼ | Asp cul Cir cae | Ste arc |
| Psi luc - | Pol sim | Rhi gem Myr sma | | Rhi exp 📲 🕂 Bel sub 🕂 📟 | Umb tor Ama con |
| Umb cru 🕂 🗰 👘 | Por fla 🛑 🚽 | Por fla | ≣ ++++ | Umb tor | Ste gla |
| Bel sub | Cal exs | Rhi ina Psi luc | ┇┇ | Lec con Psi luc | Lep rig H |
| Ver aet | Asp cul 🗰 | Aca sin Ste bot | ** | Cla sub | Can aur Bae ruf |
| Umb nyl | Rhi atr 🖷 🚽 | Ste alp | ┋┋┼┼ | Aca verr 🕂 🖷 | lon lac 🗰 🗰 🗰 |
| Ste arc | Rhi int Rhi cop | Lec lap Ver sp. | | Cal tor | Lep neg |
| Aca rug | Ste gla | Rhi exp Rhi int | | Ver mar 🕂 🗰 🚽 | Asp cul Asp cul Lec pol |
| Lec han 🚽 | Ste bot | Asp mas | ₩₩ | Umb vel 🗕 | Rhi eup |
| Umb tor | Asp mas - | Lec eff Lep sva | #### | Ste alp | Asp mas + + + + + + + + + + + + + + + + + + + |
| Lec con 🕂 🗰 | Psi luc | Umb tor | * * * + | Lec tes 🗕 🖷 | Fus got 🗰 👘 |
| Rhi atr | Ste alp | Aca bad Rhi cop | ╤╤ | Pol sim 🕂 🗰 – Lep neg 📲 🗰 – | Sta arc 🖷 👘 |
| Rhi pol | Lec int 📕 📕 | Rhi pol Lec int | | Rhi eup | Lec lap + |
| Rhi eup 📕 📕 | Rhi pol | Ste cap | ₩₫ ₩+ | Gow nig | Por tub |
| Rhi hoc | Cla des | Cla des Lec han | ╪┋╪╪ | Sta arc 📲 | Rhi int |
| Och fri | Aca verr Bel sub | Aca verr Bel sub | ┋┼┋┼ | Lec pla | Pse pub |
| Lec atr | Och and | Cla bor | ±±⊺± | Rhi hoc 🖷 | Lec aur |
| Sph glo | Cla mac | Och and Rhi geo | 2212 | Fla niv 🗰 Umb lyn 🗰 | Umb cyl 🗰 🗰 🗰 Psi luc 🕂 🗰 🗰 |
| Ste bot | Xan ele | Por tub Ion lac | <u>+</u> +++ | Lec aur | Rhi hoc |
| Lep rig 🖶 📕 | Lep neg 🗮 📕 | Rhi eup | ₩ ₩+₩ | Sph glo | Lec pla |
| Asp mas | Lec atr | Lec aur Lep neg | ** | Umb hyp | Lec tes |
| Umb arc | Umb cyl | Umb hyp Cla mac | ±±-± | Lec atr | Cir cae |
| Umb cyl | Umb hyp 🖶 🗮 🗮 🗮 🗮 | Umb lyn | ¥T¥ | Asp mas | Aca verr |
| Cla mac | Umb dec 🖬 👘 | Umb cyl Umb apr | **** | Rhi geo | Umb lyn |
| Lec pla 📕 📕 | Umb arc 🗰 🗰 🗰 | Umb dec | ≣⊹∓≣ | Cla chl 🗰 | Cla des 🚽 🛢 🚽 |
| Aca verr | Umb apr | Orp mor Lep rig | ₩ | Cla str 📲 | Umb hyp |
| Umb vir | Cla chl | Cla chl Xan ele | <u> </u> | Ion lac 🗰 🗰 🖬 | Orp mor |
| Umb hyp | Lec aur 🗰 👘 | Bae ruf | ≣⊹∔≣ | Orp mor | Umb vel - |
| Rhigeo | Cet isl | Och fri Umb arc | **** | Por tub | Ste bot Cla bor |
| Sta arc Bae ruf | Rhi hoc 🗰 🗰 | Art alp Cla str | <u> </u> | Cla mac 📲 🕂 Art alp 🚽 🔳 | Ver mar |
| Fla niv 🖷 👘 | Sta arc 🗰 🚽 🗰 | Fla niv | ≣⊹∔≣ | Och and | Cla sub |
| Fus got | Cla str 🗰 🗰 | Fus got Por tho | ¥,,,,,,,,,,,,,,,,,,,,,,,,,,,,,,,,,,,, | Art cit | Pol sim - Pol si |
| Gow nig 🗰 👘 | Art cit | Gow nig Pse pub | <u>+</u> ++ | Can aur | Gow nig |
| Ion lac | Por tho | Can aur | ≣⊥⊥≣ | Can vit 🗕 🖬 | Aca ver |
| Can vit | Por tub Gow nig | Can vit Lec pol | **** | Rhi pol Ste arc | Rhi ina |
| Art alp | Pse pub | Rhi hoc Lec atr | **** | Ste cap | Fla niv |
| Art cit 🚽 🗰 | Ion lac | Cet isl | ┋┼┼┋ | Umb cru | Umb vir 🕂 🗰 🗰 |
| Por tho | Rhi eup | Sph glo Art cit | ┋┼┼┋ | Aca rug | Cet isl |
| Lec tes Umb apr | Lep rig 🗰 🗰 | Sta arc Umb vir | **** | Umb nyl Lep rig | Sph glo |
| Cir cae 🕂 📕 | Lec pol | Ste riv | ŧ∏ŧ | Bae ruf | Art alp |
| Umb vel | Rhi geo | Tre atr Pha nig | **** | Cla des | Pha nig Phy cae |
| Xan ele | Pha nig Phy cae | Phy cae Phy dub | + | Pha nig Phy cae | Phy dub Cla str |
| Cla des 🗕 📕 | Phy dub | Lec pla | | Phy dub | Art cit 🕂 🗰 |
| Pha nig | Lec tes | Lec tes Cir cae | ;;; ;;;; | Umb apr | Por tho Cla chl |
| Phy dub 🕂 📕 | Umb vel | Umb vel | ++∓± | Aca mol | 🖷 Och and 🕂 🖷 🖷 |
| Aca mol Bue ins | Aca mol Bue ins | Aca mol Bue ins | | Bue ins Cla pyx | Aca mol Bue ins |
| Cla pyx Pol sep | Cla pyx Pol sep | Cla pyx Pol sep | | Pol sep | Cla pyx Pol sep |
| Pse min 🕂 📕 | Pse min | Pse min | ┼┼┼≣ | Asp cir | 🖷 Pse min 🗕 🖷 |
| Asp cir Lec tor | Asp cir | Asp cir Lec tor | ╪ | Lec tor Rhi mel | Asp cir Lec tor |
| Rhi mel | Rhi mel 🚽 🖶 | Rhi mel Cet cri | <u>+++</u> | Cet cri | Rhi mel |
| Cet nig 🕂 🗰 | Cet cri Cet nig | Cet nig | +++ | Ste gla Cet nig | Cet cri Cet nig |
| Lec dem | Lec dem | Lec dem Lep ebu | | Lec dem | Lec dem Lep ebu |
| Bac bag Usn sph | Bac bag | Bac bag | ╧┼┼┋ | Bac bag | Bac bag |
| Mic inc 🕂 🗰 | Usn sph Mic inc | Usn sph Mic inc | ++++ | Usn sph — Mic inc — | Usn sph Mic inc |
| Ver xyl | Ver xyl | Ver xyl Cet eri | ;;;; | Ver xyl | Ver xyl |
| Xan sor 🕂 📕 | Xan sor | Xan sor | <u>++</u> +≣ | Xan sor | 📕 Xan sor 🕂 🖷 |
| Cla mit Par sax | Cla mit Par sax | Cla mit Par sax | | Cla mit Par sax | Cla mit Par sax |
| Phy ten Pel can | Phy ten Pel can | Phy ten Pel can | <u> </u> | Phy ten Pel can | Phy ten Pel can |
| Cla poc 🕂 🚔 | Cla poc | Cla poc | +++ | Cla poc | Cla poc 🕂 🛱 |
| Pel mal Pha end | Pel mal Pel mal | Pel mal Pha end | | Pel mal Pha end | Pel mal Pha end |
| | | | | | |

Fig. 3 Association matrices of lichen species and 4-grade-scaled habitat factors. Abbreviations indicate: (*i*) Ice – time since deglaciation; Dis – distance from the shoreline; Alt – elevation; Sub – substrate texture; Geo – intensity of geomorphological processes; (*ii*) Veg – dominant vegetation; Cov – vegetation cover; Fer – ornithogenic fertilization intensity; Moi – moisture; Win – wind exposure. For variable specifications and lichen species acronyms see "Material and methods" and Tab. 3.

factor influencing the quantitative and qualitative diversity of lichens that determines the development of various communities (Fig. 3A). Only 10% of the recorded lichens were exclusively noted in sites classified into the Ice-1 and Ice-2 categories. Seventy lichen species were noted in areas classified into the Ice-3 category, including 18 species occurring exclusively in Ice-3 habitats. Similarly, 77 lichen species were noted in sites classified into the Ice-4 category, including 29 species occurring exclusively in these habitats. The biotic factors, including vegetation cover (Cov), ornithogenic fertilization intensity (Fer), and dominant vegetation type (Veg) mainly grouped the lichen species into two classes (Class 1 and Class 4). The lichen species found in habitats classified into either Class 2 or Class 3 of Cov, Fer, and Veg were observed sporadically (Fig. 3B).

Fig. 4 shows variation in patterns of species richness across the considered environmental variables. The most pronounced changes in species richness appear to be related to variation in abiotic factors, including the time since deglaciation (Ice), distance from the shoreline (Dis), elevation (Alt), and intensity of geomorphological and hydrological processes (Geo). For instance, species richness clearly increased as time since glacier retreat also increased. Patterns related to the distance of habitats from the sea coast and habitat elevation indicate that mountain ridges and slopes up to the altitude of 150 m a.s.l. hosted considerably larger numbers of species than lower, coastal areas or steeper mountain slopes and peaks. Other factors were also important and often strongly affected species richness. Unstable sands and fine gravels were poorly colonized by lichens. Contrasting patterns were identified in the effects of biotic factors on lichen richness, as extreme values of ornithogenic fertilization, moisture, and the abundance of mosses and vascular plants seemingly promoted lichen species richness, while lower species richness were associated with habitats exhibiting less extreme values.





Discussion

Taking into account the number of lichen taxa known from the Svalbard archipelago (>740) [6] and the ca. 200 taxa reported from the western part of Sørkapp Land [15–18], a total species richness of 128 species (114 reported in the current study and 14 species previously reported by Krzewicka and Maciejowski [14] but not recorded here) can be considered as relatively low. However, it is worth noting that the relatively low lichen species richness in the study area is analogous to prior reports on the diversity of vascular plants, which reported richness of only 20–25 species [3] (also personal data). In contrast, 82 species are known from western Sørkapp Land [28,29]. These patterns of low diversity are likely related to differences in glaciation history between study areas, with the current study area being almost completely covered by glaciers during the Little Ice Age but having recently been the subject of considerable deglaciation [3,5]. Increases in the severity of climatic conditions are also likely an important factor limiting biological colonization and ecosystem development processes [1].

One of the goals of our study was to provide insights into the factors that are responsible for the local distribution and diversity of lichens. Therefore, the sampling design covered a broad range of habitats that are typical for the deglaciated areas of southeastern Spitsbergen. Significant differences in the environmental characteristics of the sampling sites are related primarily to their geological and climatological history [5,30]. From a lichenological point of view, the foot of Koval'skijfjella and areas in the vicinity of the Daudbjørnpynten headland are the most interesting since both sites are characterized by high lichen diversity (39 and 53 species, respectively). These sites are generally similar in terms of their environmental conditions, including distance from the sea, elevation, intensity of geomorphological processes, moisture content, and ornithogenic fertilization (see Tab. 2). Nevertheless, the sites differed considerably in their glaciation history. The Daudbjørnpynten headland was ice-free during the Little Ice Age while the site at the foot of Koval'skijfjella was covered by ice until the beginning of the twentieth century when the glacier began to retreat [3,8]. In spite of this, both sites are, at present, overgrown by a well-developed moss-lichen tundra with a large number of vascular plants. This is likely due to the high moisture regime and strong ornithogenic fertilization at these sites, both of which are crucial factors in the development of nutrient-rich soil [31,32].

The rich lichen biota of both sites, in addition to numerous epilithic taxa, also consists of epigeic and epibryophytic species, among which patches of *Flavocetraria nivalis*, *Cetraria islandica*, *Sphaerophorus globosus*, and *Cladonia* spp. were the most common. Whereas on rocks and boulders, *Umbilicaria* spp., foliose lichens common in some polar and alpine regions [33,34], grow abundantly forming the main visual component of the epilithic biota. High variation in the stages of lichen thalli development is symptomatic among encountered lichens. This variability is often associated with older deglaciation events and substratum stability, which appear to be decisive factors controlling lichen development in Svalbard [6,18,35].

Many species were found across the other sampling sites, and only a few, i.e., *Cladonia mitis*, *C. pocillum*, *Flavocetraria nivalis*, and *Rhizoplaca melanophthalma*, seemed to be restricted in their distribution. All of these species are either foliose or fruticose macrolichens and also occur frequently on the opposite side of the island on its west coast [6]. The species richness of Koval'skijfjella and areas in the vicinity of Daudbjørnpynten is comparable with that of some areas of the west coast, for example 43 species of lichens were noted on the Longyearbreen moraine and 60 on the Irenebreen moraine [18].

Considering the importance of glaciation history in determining lichen species distribution and richness, it is not surprising that the lowest species richness is associated with recently deglaciated habitats (i.e., Sykorabreen peripheries) or the recent presence of permanent snowfields (i.e., Tvillingtoppen summit). On the other hand, substratum instability due to intensive geomorphological and/or hydrological processes (i.e., at the Daudbjørnpynten headland and the foot of Geologtoppen) are responsible for the limitation of the development of lichen biotas.

It should be mentioned that a remarkable number of the recorded species appeared to be seemingly rare in the investigated area. Unfortunately, inaccessible but important habitats, such as vertical rock cliffs, can be accidentally omitted during field research. Thus, the actual species richness in the area can still be considerably underestimated. Considering the current rapid climate change and related ecological implications, further targeted studies are needed to provide a complete assessment of tundra vegetation diversity and a baseline for the monitoring of environmental changes in the area.

Conclusions

- One hundred fourteen species of lichen were identified in the study area and 80 of them are reported for the first time from southeastern Spitsbergen.
- The terricolous species *Verrucaria xyloxena* has been recorded for the first time from Svalbard.
- The species richness at sampling sites is highly variable. None of the lichens was recorded from every site while most of them were recorded only once or twice. This indicates a high heterogeneity in species distribution.
- Comparisons between lichenological data from 2005 and 2016 provide evidence for the phenomenon of rapid succession in the lichen biotas of the studied area.
- Local abiotic environmental factors have the greatest impact on the occurrence
 of some patterns of lichens. The most important are: geomorphological processes
 (including cryogenic, frost, slope, wind, and marine-coastal processes), proprieties
 of bedrock (mainly granulation and degree of soil formation, usually conditioned by
 intensity of ornithogenic fertilization), as well as the amount of time since deglaciation.

References

- Sulikowska A, Wypych A, Mitka K, Maciejowski W, Ostafin K, Ziaja W. Summer weather conditions in 2005 and 2016 on the western and eastern coasts of south Spitsbergen. Pol Polar Res. 2018;39(1):127–144. https://doi.org/10.24425/118741
- 2. Maciejowski W, Michniewski A. Variations of weather on the east and west coasts of south Spitsbergen, Svalbard. Pol Polar Res. 2007;28(2):123–136.
- 3. Ziaja W, Maciejowski W, Ostafin K. Northeastern Sørkappland landscape dynamics. Cracow: Jagiellonian University Press; 2007.
- Ziaja W. Life expansion in Sørkapp Land, Spitsbergen, under the current warming. Rev Environ Sci Biotechnol. 2006;5:187–191. https://doi.org/10.1007/s11157-006-9102-3
- Ziaja W, Maciejowski W, Ostafin K. Coastal landscape dynamics in NE Sørkapp land (SE Spitsbergen), 1900–2005. Ambio. 2009;38(4):201–208. https://doi.org/10.1579/0044-7447-38.4.201
- 6. Øvstedal D, Tønsberg T, Elvebakk A. The lichen flora of Svalbard. Sommerfeltia. 2009;33:3–393. https://doi.org/10.2478/v10208-011-0013-5
- 7. Wassiliew (Vasiliev) AS. II. Feuille de milieu. 1:200,000 [map]. In: Missions scientifiques pour la mesure d'un arc de méridien au Spitsberg, Miss. St. Pétersbourg: Publication de l'Académie des Scientes de Russie; 1907.
- 8. Ziaja W. Geosystem development of Sørkappland, Svalbard. Cracow: Jagiellonian University Press; 1999.
- Nuth C, Kohler J, König M, von Deschwanden AV, Hagen JO, Kääb A, et al. Decadal changes from a multi-temporal glacier inventory of Svalbard. Cryosphere. 2013;7:1603– 1621. https://doi.org/10.5194/tc-7-1603-2013
- Grémillet D, Fort J, Amélineau F, Zakharova E, Le Bot T, Sala E, et al. Arctic warming: nonlinear impacts of sea-ice and glacier melt on seabird foraging. Glob Chang Biol. 2015;21(3):1116–1123. https://doi.org/10.1111/gcb.12811
- Frenot Y, Gloaguen JC, Cannavacciuolo M, Bellido A. Primary succession on glacier forelands in the subantarctic Kerguelen Islands. J Veg Sci. 1998;9:5–84. https://doi.org/10.2307/3237225
- Jorgenson MT, Marcot BG, Swanson DK, Jorgenson JC, Degange AR. Projected changes in diverse ecosystems from climate warming and biophysical drivers in northwest Alaska. Clim Change. 2015;130:131–144. https://doi.org/10.1007/s10584-014-1302-1

- Wietrzyk P, Węgrzyn M, Lisowska M. Vegetation diversity and selected abiotic factors influencing the primary succession process on the foreland of Gåsbreen, Svalbard. Pol Polar Res. 2016;37(4):493–509. https://doi.org/10.1515/popore-2016-0026
- Krzewicka B, Maciejowski W. Lichen species from the northeastern shore of Sørkapp Land (Svalbard). Polar Biol. 2008;31:1319–1324. https://doi.org/10.1007/s00300-008-0469-1
- 15. Olech M. Lichens of the NW Sörkapp Land (Spitsbergen). Zeszyty Naukowe Uniwersytetu Jagiellońskiego, Prace Botaniczne. 1990;21:197–210.
- Elvebakk A, Hertel H. Part 6. Lichens. In: Elvebakk A, Prestrud P, editors. A catalogue of Svalbard plants, fungi, algae and cyanobacteria. Oslo: Norsk Polarinstitutt; 1996. p. 271–359. (Skrifter; vol 198).
- 17. Øvstedal D, Tønsberg T, Elvebakk A. The lichen flora of Svalbard. Sommerfeltia. 2009;33:3–393. https://doi.org/10.2478/v10208-011-0013-5
- Wietrzyk P, Węgrzyn M, Lisowska M. Lichen diversity on glacier moraines in Svalbard. Cryptogam Mycol. 2017;38:67–80. https://doi.org/10.7872/crym/v38.iss1.2017.67
- 19. Thomson JW. American Arctic lichens I: the Macrolichens. New York, NY: Columbia University Press; 1984.
- Thomson JW. American Arctic lichens II: the Microlichens. Madison, WI: University of Wisconsin Press; 1997.
- 21. Brodo IM, Sharnoff SD, Sharnoff S. Lichens of North America. New Haven, CT: Yale University Press; 2001.
- 22. Smith CW, Aptroot A, Coppins BJ, Fletcher A, Gilbert OL, James PW, et al. The lichens of Great Britain and Ireland. London: British Lichen Society; 2009.
- 23. Wirth W. Die Flechten Deutschlands. Stuttgart: Eugen Ulmer; 2013.
- 24. Orange A, James PW, White FJ. Microchemical methods for identification of lichens. London: British Lichen Society; 2001.
- 25. Index Fungorum [Internet]. 2018 [cited 2018 Feb 15]. Available from: http://www.indexfungorum.org/names/names.asp
- MycoBank [Internet]. 2018 [cited 2018 Feb 15]. Available from: http://www.mycobank.org/
- 27. Brower JC, Kile KM. Seriation of an original data matrix as applied to palaeoecology. Lethaia. 1988;21:79–93. https://doi.org/10.1111/j.1502-3931.1988.tb01756.x
- Dubiel E. Vascular plants of the NW Sörkapp Land (Spitsbergen). Distribution and habitats. Zeszyty Naukowe Uniwersytetu Jagiellońskiego, Prace Botaniczne. 1990;21:7– 33.
- 29. Dubiel E, Olech M. Plant communities of NW Sörkapp Land (Spitsbergen). Zeszyty Naukowe Uniwersytetu Jagiellońskiego, Prace Botaniczne. 1990;21:35–74.
- Dallmann WK, Nagy J, Salvigsen O. Text: geological map Svalbard 1:100,000, C12G Markhambreen. Oslo: Norsk Polarinstitutt; 1994. (Norsk Polarinstitutt Temakart; vol 22/23).
- Zmudczyńska K, Zwolicki A, Barcikowski M, Barcikowski A, Stempniewicz L. Spectral characteristics of the Arctic ornithogenic tundra vegetation in Hornsund area, SW Spitsbergen. Pol Polar Res. 2009;30:249–262. https://doi.org/10.4202/ppres.2009.12
- Ali SH, Alias SA, Hii SY, Smykla J, Pang KL, Guo SY, et al. Studies on diversity of soil microfungi in the Hornsund area, Spitsbergen. Pol Polar Res. 2013;34:39–54. https://doi.org/10.2478/popore-2013-0006
- 33. Krzewicka B, Smykla J. The lichen genus Umbilicaria from the neighbourhood of Admiralty Bay (King George Island, maritime Antarctic), with a proposed new key to all Antarctic taxa. Polar Biol. 2004;28:15–25. https://doi.org/10.1007/s00300-004-0638-9
- Krzewicka B, Flakus A. New records of the genus Umbilicaria (Umbilicariaceae, lichenized Ascomycota) from Bolivia. Cryptogam Mycol. 2010;31:441–451.
- 35. Wietrzyk P, Rola K, Osyczka P, Nicia P, Szymański W, Węgrzyn M. The relationships between soil chemical properties and vegetation succession in the aspect of changes of distance from the glacier forehead and time elapsed after glacier retreat in the Irenebreen foreland (NW Svalbard). Plant Soil. 2018;428(1–2):195–211. https://doi.org/10.1007/s11104-018-3660-3