DOI: 10.11598/btb.2014.21.1.4

BIOTROPIA Vol. 21 No. 1, 2014: 38 - 52

EXOTIC PLANTS IN HALIMUN SALAK CORRIDOR:MICRO-ENVIRONMENT, DETECTION AND RISK ANALYSIS OF INVASIVE PLANTS

DECKY INDRAWAN JUNAEDI¹, DODO²

¹ Cibodas Botanical Garden, Indonesian Institute of Sciences (LIPI), PO. BOX 19 SDL Sindanglaya, Cipanas, Cianjur 43253, ² Centre for Plant Conservation, Bogor Botanical Garden, Indonesian Institute of Sciences (LIPI)

Received 18 June 2013/Accepted 2 June 2014

ABSTRACT

Research of exotic plant species detection and risk analysis of invasive plant was conducted in Halimun-Salak corridor area. This study aimed to conduct inventory of exotic plant species in this area and to perform risk analysis of invasive to the exotic plants found. The invasion risk assessment of detected exotic plants was analyzed using Weed Risk Assessment Procedure (WRAP) method. Moreover, analysis of multi-dimensional scaling (MDS) based on inequality was performed on relative humidity, light intensity, and soil pH. There are eleven exotic plant species consisted of three tree species and eight species of herbs/shrubs. *Austroenpatorium inulifolium* and *Camellia sinensis* are the exotic species with the highest and the lowest WRAP score, respectively. MDS analysis shows that exotic tree species have similar environmental variables. Moreover, environmental variables of *Clidemia hirta* are relatively different from other exotic species found in the Halimun-Salak corridor.

Recommendations for the management of invasive exotic plant species in the area are: immediate management implementation, priority of eradication to exotic plants that have not been abundant but have high risk score, two management options (gradual eradication or containment) should be considered for exotic plants with very high WRAP score, such as *Ageratina riparia, Austroeupatorium inulifolium* and *Chromolaena odorata.*

Key words: plant ecology, Halimun-Salak corridor, Multi-Dimensional Scaling, Weed Risk Assessment, invasive plant, conservation

^{*} Corresponding author : deqee82@gmail.com

Exotic Plants in Halimun Salak Corridor - Decky Indrawan Junaedi et al.

INTRODUCTION

Halimun-Salak corridor ecosystem is important because it is not only a mountain forest ecosystem, but also acts as a connecting corridor between Mount Salak and Mount Halimun. Moreover, Halimun-Salak corridor has several risk factors associated with the threat to ecosystem integrity. Along with habitat degradation, fragmentation and disturbance from human activities, invasive alien species (IAS) (including invasive alien plants) being one of the factors that poses a threat to the integrity of the Halimun-Salak corridor ecosystem (JICA 2005). Within an 11 years period (1990-2001), the width of the Halimun-Salak corridor has decreased from 1.4 km (1990) to 0.7 km (2001) (Cahyadi 2003). On the other hand, there are lack of studies on invasive species in South East Asia, where the biodiversity hotspot lies in (Peh 2010).

Considering invasive species issues, detection and risk analysis of invasive plants are needed in the management of invasive plants. Upon the detection, alien species which potentially become invasive could be detected and managed earlier so that management cost becomes cheaper. By doing risk assessment, existed exotic plants, either invasive or not invasive can be estimated and ranked due to its invasiveness rates or invasiveness possibilities. Therefore, management prioritization of exotic invasive plants will be accomplished easier with risk assessment. Risk assessment reflects the chances of an exotic species to become invasive in the future or reflects the rate of invasiveness itself. Weed Risk Assessment Procedure (WRAP) (Virtue *et al.* 2008) is a risk assessment system used to assess the risk of invasive plant species from an exotic species that are already existed in a new host area.

The objective of this study was to conduct inventory of exotic plants (either invasive or not invasive (yet)) that are already existed in the Halimun-Salak corridor. This study also aimed to look at the risk of exotic plants to become invasive in the Halimun-Salak corridor. In addition, this study also aimed to analyze the diversity of habitat environment (micro-environment) variables (pH, light intensity and air humidity) of areas where exotic species were detected.

MATERIALS AND METHODS

Study site

Halimun-Salak corridor is the area that connects Mount Salak and Mount Halimun. Halimun-Salak corridor included as a part of Halimun-Salak National Park based on Minister of Forestry Decree No. 175/Kpts-II/2003 dated June 10, 2003. Northern part of the corridor is part of administrative region of Bogor covering area as large as 1662.72 hectares. Southern part of the corridor is included in the district of Sukabumi which covered 2533 hectares. The altitude range of Halimun-Salak corridor is from 1000 m above sea level to 1400 m above sea level. Annual rainfall in the Halimun-Salak corridor ranges from 4000 mm to 5000 mm per year (JICA 2005).

Exotic plants detection

Exotic species inventory was conducted at 27 observation points in 7 different locations in the Halimun-Salak corridor. Sampling areas covered by the detection sampling are: Bivak, Legok Buluh, Cigorowek-3, Palahlar, Pasir Panjang, Pasir Bedil and Kubang (Table 1).

Tabel 1. Detection sampling location in Halimun-Salak corridor

Location	Coordinates		Altitude	Sampling	AR/FI	
Location	S	Ε	(m asl)	number	AK/ FI	
Bivak	06044'59.8"	106º36'47.9"	1100	6	AR and FI	
Legok Buluh	06044'53.0"	106037'07.0"	1068	6	AR and FI	
Cigorowek-3	06044'42.1"	106038'01.3"	1015	4	AR and FI	
Palahlar	06044'53.1"	106037'22.6"	1021	2	AR	
Pasir Panjang	06045'11.2"	106037'12.6"	1061	3	AR and FI	
Pasir Bedil	06045'06.9"	106036'54.6"	1069	2	AR	
Kubang	06º45'17.6"	106037'52.2"	1042	4	AR and FI	

Notes: AR= adjacent to footpath, FI= forest interior

Detection samplings were conducted in two types of locations. The first location type is the area adjacent to forest access road into the woods with the assumption that the exotic species introduction pathway is via humans (carried away to the forest by humans). The second location type is the area inside the forest interior with the assumption that in addition to human pathways, exotic species can also be dispersed by the help of animals, wind and other vectors.

At each sampling point, exploratory observation of the exotic plant species was conducted within a radius of 3 meters from the point of observation. Exotic plant species were observed and recorded.

Invasiveness risk assessment

Exotic plants that have been detected were then assessed by using Australia Weed Risk Assessment Procedure (WRAP) (Virtue *et al.* 2008) to assess the risk of invasiveness. WRAP is a framework used to analyze the risk of an invasive exotic plant that are already existed in an invaded area. WRAP consists of questions that should be answered and then scoring was performed based on the answers. The scoring decision was conducted fully based on available scientific information provided from online global invasive plant database such as Pacific Island Ecosystem at Risk (PIER) and Invasive Species Specialist Group (ISSG), IUCN database. Total accumulated value of all WRAP scoring answer was expressed as a risk score. The risk scores are quantitative and can be compared between one species and another in the analysis. WRAP used in this study were adapted and modified to match the conditions and circumstances in the study locations as provided in Annex 1. Accuracy of the risk assessment results is measured using logistic regression analysis to generate the ROC curve (receiver operating characteristic, using MYSYSTAT 13) that describes how accurate risk analysis model used (Quinn & Keough 2002). Logistic regression follows the equation:

 $\Pi(\mathbf{x}) = e^{g(\mathbf{x})} / (1 + e^{g(\mathbf{x})}).....1)$

where: $g(x) = \beta 0 + \beta 1$ (WRAP score), and $\Pi(x)$ is the opportunity of exotic species (i) will become invasive. Definition of invasive exotic plants obtained (real data) was defined as the relative frequency (FR) more than 10%.

Micro-environment

On every detection sampling plot, ecological (micro-environment) data were recorded for analysis of ecological habitats. Habitat ecological data recorded include: air relative humidity, light intensity, and soil pH. Analysis of multi-dimensional scaling (MDS) was based on inequality using XLSTAT software (Microsoft Excel add-in) and was conducted based n micro-environment data. MDS analysis was used to examine the degree of differences among detected exotic species based on its micro-environment/ micro-habitat variables measured.

RESULTS AND DISCUSSION

Based on the sampling detection of exotic plants in 27 locations of the study site, species area curve is presented in Figure 1. The curve indicates the relation between the numbers of sampling plots which was taken with the addition of new exotic species detected.

Detected exotic plants in the Halimun-Salak corridor based on modified WRAP scoring results are presented in Table 2.

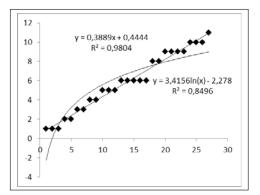


Figure 1. Species-sampling relation curve that describes the relation between the number of sampling (x axis) and new exotic species counted (y axis)

Table 2	Table 2. Detected exotic plant species in Halimun-Salak corridor, occurrence frequency in all total samplings and risk assessment score based on modified Weed Risk	: species in Halimur eed Risk	1-Salak corridor,	occurrenc	se freque	ncy in all total sampl	ings and risk a	ssessment score
No	Species Name	Author	Occurence Frequency	ЯH	FR	Relative Occur rence Frequency (%)	Invasive (I) / Not (N)	Modified WRAP score
1	Ageratina riparia	(Regel)	1	0.04	0.01	1.28	Z	23
7	Austroeupatorium inulifolium	(Kunth) R.M.King & H.Rob.	19	0.7	0.21	26.92	Ι	24
3	Bellucia pentamera	Naudin	11	0.41	0.12	15.38	Ι	18
4	Calliandra calothyrsus	Meisn.	6	0.33	0.1	12.82	I	16
ĿΩ	Camellia sinensis	(L.) Kuntze	1	0.04	0.01	1.28	Z	6
9	Chromolaena odorata	(L.) R.M.King & H.Rob.	6	0.33	0.1	12.82	Ι	19
4	Cinchona pubescens	Vahl	1	0.04	0.01	1.28	Z	16
8	Clidemia birta	(L.)D.Don	8	0.3	0.09	11.54	I	17
6	Lantana camara	L.	2	0.07	0.02	2.56	Z	16
10	Maesopsis eminii	Engl.	4	0.15	0.04	5.13	Ζ	14
11	Spermacoce alata	Aubl.	6	0.22	0.07	8.97	Z	16

42

Exotic Plants in Halimun Salak Corridor - Decky Indrawan Junaedi et al.

ROC curves that illustrate the accuracy of the risk analysis model are presented in Figure 2. The value of area under the ROC curve is 0.817. This value showed that the accuracy of the logistic regression model is approximately 81.7%

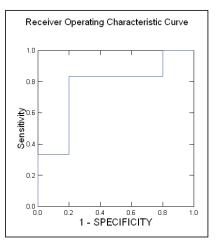


Figure 2. ROC (*receiver operating characteristic*) curve that determines the accuracy of the logistic regression conducted in the risk assessment

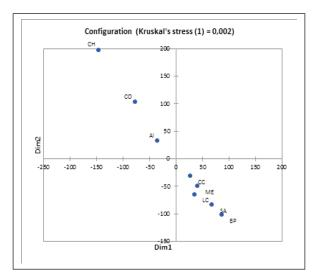


Figure 3. MDS configuration of three environment variables of detected exotic plants: soil pH, light intensity and air humidity. Dimension 2 was used in the configuration. Detected exotic species are, AI: *Austroeupatorium inulifolium*, BP: *Bellucia pentamera*, CC: *Calliandra calothyrsus*, CO: *Chromolaena odorata*, CH: *Clidemia hirta*, LC: *Lantana camara*, ME: *Maesopsis eminii* and SA: *Spermacoce alata*

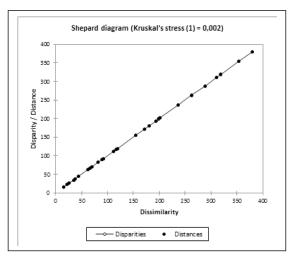


Figure 4. Shepard diagram of MDS analysis of three environment variables: soil pH, light intensity and air humidity

MDS analysis results based on three environmental variables (pH, light intensity and air humidity) are presented in Figure 3. Kruskal stress value of 0.002 indicates that the model configuration presented in Figure 3 is valid. The valid Kruskal stress value is smaller than 0.1 (Quinn & Keough 2002).

Shepard diagram of MDS analysis is presented in Figure 4. Shepard diagram indicates the reliability of the data used in the MDS analysis.

Based on the detection results, from totally 11 exotic species detected, four of them are tree species: *Maesopsis eminii*, *Cinchona pubescens*, *Calliandra calothyrsus* and *Bellucia pentamera*. The rest of other seven species are herbaceous/shrubs. Based on detection sampling data, two exotic tree species having FR value above 10% are *Bellucia pentamera* and *Calliandra calothyrsus*. *Bellucia pentamera* is native to South America (Backer & Backhuizen 1963). This plant is likely to spread rapidly in the Halimun-Salak corridor because of rapid spread through the animal's assistance that eats the fruit.

Exotic species can become invasive when it got past the "barrier" that exists in the invaded locations (Theoharides & Dukes 2007). In general, exotic plants have become invasive when it is said to have had offspring and form new colonies that are relatively numerous and have an adverse impact to invaded ecosystems (Richardson *et al.* 2000). However, not all exotic species detected are able to reach interior part of the forest where the forest canopy cover is still relatively intact. Most of the exotic plants of the Asteraceae found in the exterior forest areas or in the forest gaps (forest openings). MDS analysis showed that two Asteraceae species (*C. odorata* and *A. inulifolium*) have different positions relative to the other exotic species due to different types that formed on the configuration. The different position in the MDS

configuration refers to different micro-environment preferences. Therefore, *C. odorata* and *A. inulifolium* have relatively different micro-environment preferences compared to other exotic plants that are clustered in different quadrants (Fig. 3). Even though *A. inulifolium* has the highest WRAP value and refers to high risk to become invasive, but the environmental constraints (the intensity of light/canopy shade availability) becomes the limiting factor for these two species to become very invasive. However, if there is a gap occurred in the forest area, this species will be able to establish and invade.

Another interesting point is the grouping of exotic tree species in the same quadrant of the MDS analysis result (*Maesopsis eminii*, *Calliandra calothyrsus* and *Bellucia pentamera*) (Fig. 3). Habitat preference (relative humidity, light intensity, and soil pH) were similar among these three exotic tree species in Halimun-Salak corridor. These three exotic tree species were mostly found in the interior forest, not in the forest edges. Indeed, these three exotic tree species have not reached invasive stage. However, after a period of adaptation time (lag time), these species will quickly become invasive and will have an impact on the Halimun-Salak corridor ecosystem. Time lag determines exotic plant species to become invasive (Hobbs & Humpries 1995). IAS management in Halimun-Salak corridor should be focused on species that are already existed in the forest interior. Effective and efficient management can minimize the cost of subsequent management (Radosevich 2007).

Clidemia hirta's micro-environment preference (three variables: soil pH, light intensity and relative humidity) is very different from almost all exotic species recorded. Backer and Backhuizen (1963) mentioned that *C. hirta* naturalized in West Java, especially around Bogor. In its native range in South America and the Caribbean, *C. hirta* dominates open areas, forest edges and forest openings/ disturbed forest and is rarely found under the shade-covered forests floor (DeWalt *et al.*, 2004). But DeWalt *et al.* (2004) also have indicated that *C. hirta* is more shade tolerant in the invasion region than in the native range. *C. hirta* included as one of the 100 worst invasive species in the world (ISSG 2006).

Ageratina riparia and Lantana camara is an interesting case in this study. WRAP values of *A. riparia* and *L. camara* are relatively high, while the results of the detection sampling populations is relatively low (Table 2). There are several factors that may explain the low number of sampling populations of *A. riparia* and *L. camara*. First, the number of sampling may be relatively small compared to the pattern of spread of this species in the Halimun-Salak corridor. With the equal number of sampling units, the representation of the types of populations obtained with the clumped distribution pattern is more adequate than diffuse or random dispersal patterns. Secondly, *L. camara* is not (or not yet?) penetrating the ecological constraints that exist in the Halimun-Salak corridor forest to reach the invasive stage. *L. camara* naturally occurs in open areas and the seed germination is inhibited by low light intensity (Gentle & Duin 1997, 1998).

CONCLUSIONS

There are 11 species of exotic plants in the Halimun-Salak corridor area consisted of three woody tree species and eight herbs/shrubs species. *Lantana camara* is an exotic species that has the largest WRAP value (24) and *Camellia sinensis* is an exotic species with the lowest WRAP value (-4). Exotic tree species have similar environmental preferences. *Clidemia hirta* is an exotic species that has relatively different environment variables compared to other exotic species found in the Halimun-Salak corridor.

Based on the risk assessment of invasiveness and field observation conducted, some recommendations for the management of invasive exotic plant species in the Halimun-Salak corridor are: (1) management of invasive species can be done with several options, but the more immediate the implementation, the cheaper the management cost and the simpler the management methods will be, (2) eradication can be implemented to exotic plant species that have not been abundant in population but have relatively high WRAP value such as *Bellucia pentamera* and *Cinchona pubescens*. Whenever possible, eradication should start from the individual which exist in the forest interior and continue toward the outside of the forest, (3) Gradual eradication or control (containment) are two possible management options for exotic plant species that have a very high WRAP score such as *Ageratina riparia*, *Chromolaena odorata* and *Lantana camara*.

Future study should be focused on how to conduct IAS management implementation that gives the smallest impact to the ecosystem of Halimun-Salak corridor. It is important to conduct ecological study of exotic species micro-habitat as well as investigating the impact of these exotic species to Halimun-Salak corridor ecosystem.

ACKNOWLEDGEMENTS

Authors thank Soekisman Tjitrosoedirdjo for significant recommendations and review on the methodology section of this work. Authors also thank Sri Astutik for valuable discussion during field data collection, Megawati for dedicated plant identification and to Pak Uci and Pak Atma for their field assistance and guidance. This study funded by grant "Program Prioritas Nasional 9 Program Penelitian, Penguasaan, dan Pemanfaatan Iptek: Pembangunan Kebun Raya Daerah" (National Priority Program, 9 Programs for Research, Control, and Utilization of Science and Technology on the Development of District Botanical Garden).

REFERENCES

Backer CA, Backhuizen RCVDB. 1963. Flora of Java (Spermatophytes only) volume I. Groningen: N.V.P. Nordhoff.

Exotic Plants in Halimun Salak Corridor - Decky Indrawan Junaedi et al.

- Cahyadi I. 2003. Analisis Spasial Struktur dan Fungsi Koridor Hutan antara Taman Nasional Gunung Halimun dengan Hutan Lindung Gunung Salak. Bogor: Program Pascasarjana IPB, Tesis.
- DeWalt SJ, Denslow JS, Ickes K. 2004. Natural-enemy release facilitates habitat expansion of the tropical shrub *Clidemia birta*. Ecology 85(2): 471-483.
- Gentle CB, Duggin JA. 1997. *Lantana camara* L. invasions in dry rainforest open forest ecotones: The role of disturbances associated with fire and cattle grazing. Australian Journal of Ecology 22: 298-306.
- Gentle CB, Duggin JA. 1998. Interference of *Choricarpia leptopetala* by *Lantana camara* with nutrient enrichment in mesic forests on the Central Coast of NSW. Plant Ecology 136: 205-211.
- Heikkila J. 2011. A review of risk prioritisation schemes of pathogens, pests and weeds: principles and practices. Agricultural and Food Science 20: 15-28.
- Hobbs RJ, Humphries SE. 1995. An integrated approach to the ecology and management of plant invasions. Conservation Biology 9:761-770.
- Invasive Specialist Group (ISSG). 2006. Global Species Invasive Database: Clidemia hirta. Accessed 10 January 2013 from <u>http://www.issg.org/database/species/ecology.asp?si=53&fr=1&sts=sss& lang</u> <u>=EN.</u>
- JICA Team, Endangered Species. 2005. Ecological Study Halimun-Salak Corridor Mount Halimun-Salak National Park. Accessed 10 September 2011 from http://sci.kagoshima-u.ac.jp.
- Peh KSH. 2010. Invasive species in Southeast Asia: the knowledge so far. Biodiversity and Conservation 19: 1083-1099.
- Quinn GP, Keough, MJ. 2002. Experimental Design and Data Analysis for Biologist. Cambridge: Cambridge University Press.
- Richardson DM, Pysek P, Rejmanek M, Barbour MG, Panetta FD, West, CJ. 2000. Naturalization and invasion of alien plants: concepts and definitions. Diversity and Distributions 6: 93-107.
- Radosevich, SR 2007, Plant invasions and their management, chapter 3 in CIPM (ed.), Invasive plant management: CIPM online textbook, Bozeman, MT: Center for Invasive Plant Management. Accessed 2 May 2011 from http://www.weedcenter.org/textbook/index.html.
- Theoharides KA, Dukes JS. 2007. Plant invasion across space and time: factors affecting nonindigenous species success during four stages of invasion. New Phytologist 176: 256-273.
- Virtue S, Spencer, RD, Weiss, JE, Reichard, SE. 2008. Australia's Botanic Gardens weed risk assessment procedure. Plant Protection Quarterly 23: 166-178.

Annex 1. Modified Weed Risk Assessment Procedure used in the study (Virtue *et al* 2008)

IMPACTS	SCORE
1. WEED HISTORY – What is the weed history of the plant?	
• It is a weed in your region	4
• It is a weed elsewhere in Indonesia	3
• It is a weed overseas	2
 It is not known to be weedy, but other forms of the plant and/or plants in the same genus are weeds in Indonesia and/or overseas 	1
◆ The genus is not known to be weedy	0
2. COMPETITION – How well does the plant out-compete other types of plants?	
	4
 If not controlled it can grow to dominate the following three size classes of plants: 	4
trees (or emergent aquatics)	
shrubs (or surface aquatics)	
ground covers (or submerged aquatics)	2
• If not controlled, it can grow to dominate one of the above size classes of plants. OR	2
at certain times of the year it can dominate two size classesIf not controlled, it can dominate one of the above size classes at certain times of the year	1
 It is not competitive, and is readily dominated by most other plants if they are not controlled 	0
3. HEALTH – Is the plant a health risk to people and/or animals?	
• Is it highly toxic and has caused deaths	3
• It can cause significant physical injuries or illness	2
• It can cause slight physical injury or mild illness with no longlasting effects	1
• It is not a health risk to animals or humans	0
4. MOVEMENT – If the plant escapes does it have the potential to block the movement of people, animals, vehicles or water?	
 A group of plants is very tall, thorny, tangled and/or dense & impenetrable year-long A group of plants is rarely impenetrable, but does significantly undergo slow physical 	3
 March and a start of the processing of the start of the start	2
for part of the year	1
Plant has no significant effect on movement	0

Exotic Plants in Halimun Salak Corridor – Decky Indrawan Junaedi et al.

Annex1. Continued

	SCOR
5. ENVIRONMENTAL EFI cause detrimental changes t	gh density, can
• The plant has two or more	2
highly flammable l salty leaves animal invasion	source for pest
high water use	
removes habitat or	
• It has one of the above att	1
• It has none of the above at	0
6. EASE OF CONTROL - H	
 Hard. It readily tolerates on fire 	ivation, grazing or 3
• Medium. One herbicide ap	ting, grazing or fire 2
• Simple. Plants are killed by	1

POTENTIAL DISTRIBUTION

7. HARDINESS - How well is the plant adapted to the local climate?	
• In the garden it needs no maintenance to establish, grow and fbwer, if planted at the right time of year. The localclimate is similar to other places where it grows in the world. OR, it is a weed of drier, exposed land in the region or in other parts of Indonesia or overseas with similar climate types	3
• It needs some maintenance to establish when planted in the garden, but will then grow and flower well without further maintenance. The local climate is harsher in some aspects to what the plant is originally adapted to. OR, it is a weed of wetter, sheltered land in the region or in other parts of Indonesia or overseas with similar climate types	2
• It needs some maintenance to establish when planted in the garden, but can then survive unassisted. However, it grows poorly in the local climate and needs occasional maintenance during stressful periods (e.g. watering in dry months). OR, it has naturalised occasionally in the region in specialist habitats (i.e. it has a narrow ecological amplitude) but hasn't formed high-density infestations. It grows in distinctly different climates elsewhere in Indonesia or overseas	1
◆ It needs frequent maintenance and/or special conditions to grow and flower in the garden. OR, the local climate isvery different to where the plant grows elsewhere in the world and it has not been recorded as naturalised in the region or in other parts of Indonesia or overseas with similar climate types	0

Annex1. Continued

INVASIVENESS	SCOR
8. REPRODUCTION – How well does the plant reproduce?	
 The plant has all three of the following attributes: short time to seeding (within 3 years from planting for herbaceous plants, 5 years for woody plants) 	4
'volunteer' seedlings commonly come up in the garden, OR as a weed,	
seedlings are commonly seen nearby mature plants.	
mature plants produce at least 5 new plants by vegetative means per year	
• It has two of the above attributes	3
• It has one of the above attributes	2
 It has none of the above attributes, but is able to reproduce by itself It sets no seed in any natural circumstances and has no vegetative spread. The plant can only be 	1
, , , , , , , , , , , , , , , , , , , ,	
propagated with human assistance (eg. shoot cuttings). It will not naturalise. (LOW WEED RISK) 9. NATURAL SPREAD – Are the plant's propagules (seed or vegetative) likely to spread long	
 propagated with human assistance (eg. shoot cuttings). It will not naturalise. (LOW WEED RISK) 9. NATURAL SPREAD – Are the plant's propagules (seed or vegetative) likely to spread long distances to susceptible habitats by natural means? 	LWF
 propagated with human assistance (eg. shoot cuttings). It will not naturalise. (LOW WEED RISK) 9. NATURAL SPREAD – Are the plant's propagules (seed or vegetative) likely to spread long distances to susceptible habitats by natural means? Propagules are likely to be dispersed by two or more of the following: 	
 propagated with human assistance (eg. shoot cuttings). It will not naturalise. (LOW WEED RISK) 9. NATURAL SPREAD – Are the plant's propagules (seed or vegetative) likely to spread long distances to susceptible habitats by natural means? Propagules are likely to be dispersed by two or more of the following: flying animals ground animals water wind AND susceptible habitats (e.g., farmland, native vegetation, road and rail corridors, waterways) 	LWF
 propagated with human assistance (eg. shoot cuttings). It will not naturalise. (LOW WEED RISK) 9. NATURAL SPREAD – Are the plant's propagules (seed or vegetative) likely to spread long distances to susceptible habitats by natural means? Propagules are likely to be dispersed by two or more of the following: flying animals ground animals water wind AND susceptible habitats (e.g., farmland, native vegetation, road and rail corridors, waterways) are within 1 km of the gardens 	LWF
 propagated with human assistance (eg. shoot cuttings). It will not naturalise. (LOW WEED RISK) 9. NATURAL SPREAD – Are the plant's propagules (seed or vegetative) likely to spread long distances to susceptible habitats by natural means? Propagules are likely to be dispersed by two or more of the following: flying animals ground animals water wind AND susceptible habitats (e.g., farmland, native vegetation, road and rail corridors, waterways) are within 1 km of the gardens Propagules are likely to be dispersed by two or more of the above means AND susceptible habitats are within 5 km of the gardens, OR, Propagules are likely to be dispersed by one of the above means AND susceptible habitats are within 1 km of the gardens Propagules are likely to be dispersed by one of the above means AND susceptible habitats are within 5 km of the gardens one of the above means AND susceptible habitats are within 1 km of the gardens 	LWF
 propagated with human assistance (eg. shoot cuttings). It will not naturalise. (LOW WEED RISK) 9. NATURAL SPREAD – Are the plant's propagules (seed or vegetative) likely to spread long distances to susceptible habitats by natural means? Propagules are likely to be dispersed by two or more of the following: flying animals ground animals water wind AND susceptible habitats (e.g., farmland, native vegetation, road and rail corridors, waterways) are within 1 km of the gardens Propagules are likely to be dispersed by two or more of the above means AND susceptible habitats are within 5 km of the gardens, OR, Propagules are likely to be dispersed by one of the above means AND susceptible habitats are within 1 km of the gardens Propagules are likely to be dispersed by one of the above means AND susceptible habitats are within 1 km of the gardens Propagules are likely to be dispersed by one of the above means AND susceptible habitats are within 1 km of the gardens 	1.00 E

10. HUMAN SPREAD – Are the plant's propagules (seed or vegetative) likely to spread long	
distances due to human activities?	
• The plant is appealing and easily to propagate. Visitors to the gardens may intentionally take propagules (e.g., seeds, cuttings, fruit etc.) to grow elsewhere	3
\blacklozenge Propagules are likely (or known) to be dispersed by two or more of the following means:	2
people (accidentally) vehicles/machinery contaminated produce in soil	
\blacklozenge Propagules are likely (or known) to be dispersed by one of the above means	1
• Propagules are not normally spread long distances from the parent plant	0

Date	plot number	species name	Altitude (m asl)	soil pH	air relative humidity (%)	light intensity (X 2000 lux)
20/06/2012	1	Austroeupatorium inulifolium	1110	6	50	322
	2	Austroeupatorium inulifolium	1103	6.2	55	219
	3	Austroeupatorium inulifolium	1100	6.8	56	1270
	4	Austroeupatorium inulifolium	1100	6.8	56	1270
		Calliandra callothyrsus				
	5	Calliandra callothyrsus				
		Austroeupatorium inulifolium				
	6	Bellucia pentamera				
21/06/2012	7	Austroeupatorium inulifolium	1050	6	43	62
		Bellucia pentamera				
	8	Spermacoce alata	1068	6.8	52	594
		Austroeupatorium inulifolium				
		Bellucia pentamera				
	9	Austroeupatorium inulifolium	1019	6.5	47	364
		Calliandra callothyrsus				
	10	Maesopsis eminii	1056	6	51	433
		Maesopsis eminii				
	12	Austroeupatorium inulifolium	1099	6.8	37	1010
		Spermacoce alata				
		Maesopsis eminii				
		Bellucia pentamera				
		Austroeupatorium inulifolium				
23/06/2012	13	Chromolaena odorata	1046	6	49	209
		Bellucia pentamera				
	14	Bellucia pentamera	1014	6.2	49	219
		Calliandra callothyrsus				
	15	Calliandra callothyrsus	1041	6	51	697
		Bellucia pentamera				
	16	none	1003	6.5	55	267
24/06/2012	17	Austroeupatorium inulifolium	1005	6.5	50	3390
		Chromolaena odorata				
		Bellucia pentamera				
	18	Austroeupatorium inulifolium	1049	6	51	1627
		Lantana camara				
		Clidemia hirta				

Annex 2. Detection sampling data from 27 plots.

Annex 2. Continued

Date	plot number	species name	Altitude (m asl)	soil pH	air relative humidity (%)	light intensity (X 2000 lux)
		Chromolaena odorata				
		Spermacoce alata				
25/06/2012	19	Lantana camara	1036	6.2	57	90
		Clidemia hirta				
		Spermacoce alata				
		Austroeupatorium inulifolium				
		Chromolaena odorata				
	20	Cinchona succirubra	1028	6.5	57	8.6
		Bellucia pentamera				
	21	Austroeupatorium inulifolium	1010	6	58	6.1
		Chromolaena odorata				
		Bellucia pentamera				
26/06/2012	22	Austroeupatorium inulifolium	1061	6	47	29
		Calliandra callothyrsus				
		Clidemia hirta				
		Chromolaena odorata				
		Spermacoce alata				
	23	Austroeupatorium inulifolium	1020	6.4	50	1311
		Clidemia hirta				
		Bellucia pentamera				
27/06/2012	24	Calliandra callothyrsus	1028	6.8	45	1590
		Austroeupatorium inulifolium				
		Camellia sinensis				
		Clidemia hirta				
		Spermacoce alata				
		Chromolaena odorata				
	25	Maesopsis eminii				
		Austroeupatorium inulifolium				
		Clidemia hirta				
	26	Calliandra callothyrsus	1028	6.8	45	1590
		Clidemia hirta				
	27	Austroeupatorium inulifolium	1028	6.8	45	1590
		Calliandra callothyrsus				
		Clidemia hirta				
		Chromolaena odorata				
		Ageratina riparia				